REPORT OF

THE FIRST REGIONAL TECHNICAL CONSULTATION ON FISHERY STATISTICS AND INFORMATION IN SOUTHEAST ASIA

Online Meeting 21-22 September 2021



THE SECRETARIAT SOUTHEAST ASIAN FISHERIES DEVELOPMENT CENTER

SEC/SP/208 JANUARY 2022

PREPARATION AND DISTRIBUTION OF THIS DOCUMENT

Report of the First Regional Technical Consultation on Fishery Statistics and Information in Southeast Asia was prepared by the Secretariat of the Southeast Asian Fisheries Development Center (SEAFDEC). The document is distributed to the participants from the SEAFDEC Member Countries, SEAFDEC Departments and concerned institutions.

BIBLIOGRAPHIC CITATION

SEAFDEC. 2022. Report of the First Regional Technical Consultation on Fishery Statistics and Information in Southeast Asia. Southeast Asian Fisheries Development Center, Bangkok, Thailand. 147 pp

Notice of Copyright

Reference to this publication could be made provided that the publication is properly cited.

Electronic copy of this publication is also available at the SEAFDEC Institutional Repository (SIR), accessible through http://repository.seafdec.org. E-copy of the publication may be shared only for non-commercial purposes. However, public access to the e-copy of the publication could be made only through the publication URL in the SIR; and not through other domain without permission in writing from SEAFDEC.

SEAFDEC Secretariat
Suraswadi Building
Kasetsart University Campus
P.O. Box 1046, Kasetsart Post Office
Bangkok 10903, Thailand
E-mail: secretariat@seafdec.org

All rights reserved ©SEAFDEC 2022

CONTENTS

		Paragraph No.
	INTRODUCTION	1
I.	OPENING OF THE CONSULTATION	2
II.	BACKGROUND, OBJECTIVES, AND ARRANGEMENTS OF THE CONSULTATION	3
III.	INTRODUCTION ON REVISION OF THE REGIONAL FRAMEWORK OF FISHERY STATISTICS OF SOUTHEAST ASIA	4
IV.	COUNTRY PRESENTATIONS	5
V.	NEW AND UPDATED GLOBAL FRAMEWORKS RELATED TO FISHERY STATISTICS	6-8
VI.	DISCUSSION	
	6.1 Revision of the "Regional Framework for Fishery Statistics of Southeast Asia" and "Explanatory Notes of the Fishery Statistical Bulletin of Southeast Asia" (general parts)	9-10
	 6.2 Regional Compilation of Fish Processing Statistics 6.3 Regional Compilation of Fish Trade Statistics 	11-12 13-15
VII.	CONCLUSION AND RECOMMENDATIONS	16-19
VIII.	CLOSING OF THE CONSULTATION	20

ANNEXES

		Page
1.	List of Participants	5
2.	Opening Remarks by Mr. Koichi Honda, SEAFDEC Deputy Secretary-General	11
3.	Agenda	13
4.	Revision of Regional Framework for Fishery Statistics of Southeast Asia	17
5.	Country Presentation: Brunei Darussalam	19
6.	Country Presentation: Cambodia	21
7.	Country Presentation: Indonesia	25
8.	Country Presentation: Malaysia	29
9.	Country Presentation: Myanmar	31
10.	Country Presentation: Philippines	35
11.	Country Presentation: Singapore	39
12.	Country Presentation: Thailand	41
13.	Country Presentation: Viet Nam	45
14.	New and Updated Global Framworks Related to Fishery Statistics	47
15.	FAO Presentation: New and Updated Global Framworks Related to Fishery Statistics	79
16.	Revision of the "Regional Framework for Fishery Statistics of Southeast Asia" and "Explanatory Notes of the Fishery Statistical Bulletin of Southeast Asia" (general parts)	89
17.	Revision of the "Regional Framework for Fishery Statistics of Southeast Asia" and "Explanatory Notes of the Fishery Statistical Bulletin of Southeast Asia" (general parts) (as agreed at the 1st RTC in 2021)	101
18.	Regional Compilation of Fish Processing Statistics	111
19.	Availability of Data on Number of Fish Processing Establishments by Commodity and Production by Commodities	115
20.	Regional Compilation of Fish Processing Statistics (as agreed at the 1 st RTC in 2021)	117
21.	Regional Compilation of Fish Trade Statistics	119
22.	List of Fishery Commodities for Export Statistics (top 15 commodities)	125
23.	Regional Compilation of Fish Trade Statistics (As agreed at the 1st RTC in 2021)	133
24.	Closing Remarks by Mr. Koichi Honda, SEAFDEC Deputy Secretary-General	141

REPORT OF THE FIRST REGIONAL TECHNICAL CONSULTATION ON FISHERY STATISTICS AND INFORMATION IN SOUTHEAST ASIA

21-22 September 2021, Online Meeting

INTRODUCTION

1. The "First Regional Technical Consultation on Fishery Statistics and Information in Southeast Asia" was organized through the online platform from 21 to 22 September 2021. The Consultation was attended by members of the ASEAN Network on Fishery Statistics and/or representatives from the ASEAN Member States (AMSs), namely: Brunei Darussalam, Cambodia, Indonesia, Lao PDR, Malaysia, Myanmar, Philippines, Singapore, Thailand, and Viet Nam. The Consultation was also attended by a representative from the Food and Agriculture Organization of the United Nations (FAO), the SEAFDEC Secretary-General, Deputy Secretary-General, senior officials of the SEAFDEC Secretariat, and staff of the SEAFDEC Secretariat and Departments, namely: TD, AQD, MFRDMD, and IFRDMD working on fisheries data/information collection and utilization. The List of Participants appears as **Annex 1**.

I. OPENING OF THE CONSULTATION

2. The SEAFDEC Deputy Secretary-General *Mr. Koichi Honda* welcomed the participants to the Meeting. He reiterated that this Consultation is the first in a series of Consultations to be organized by SEAFDEC with the aim of revising the "Regional Framework for Fishery Statistics of Southeast Asia." He recalled that the Regional Framework for Fishery Statistics of Southeast Asia, which was developed more than a decade ago, has served as basis for SEAFDEC in compiling the fishery statistics from the AMSs and annual publication of the "Fishery Statistical Bulletin of Southeast Asia." He also mentioned that since FAO has recently facilitated the development of new statistics standards, definitions, and classifications at the global level, it is therefore necessary for SEAFDEC and the AMSs to harmonize the Regional Framework with such new development accordingly. Although this Consultation is being organized online due to the COVID-19 situation, he encouraged the participants to share their views and suggestions in order that a clear direction in improving the Regional Framework would be achieved. He then declared the Consultation open. His Opening Remarks appears in **Annex 2**.

II. BACKGROUND, OBJECTIVES, AND ARRANGEMENTS OF THE CONSULTATION

3. The Consultation took note of the Background, Objectives, and Arrangements of the Consultation as presented by the SEAFDEC Secretariat. The Prospectus including the Agenda of the Consultation appears in **Annex 3**.

III. INTRODUCTION ON REVISION OF THE REGIONAL FRAMEWORK OF FISHERY STATISTICS OF SOUTHEAST ASIA

4. In the presentation made by the Senior Information Officer of SEAFDEC Secretariat, *Ms. Saivason Klinsukhon* on the "Revision of the Regional Statistics Framework for Fishery Statistics of Southeast Asia," which focused on the proposed revision of the Regional Framework as well as on the workplan and timeframe of the revision of the Regional Framework, she also indicated that additional statistics on fish processing and fish trade would be included in the future issues of the Statistical Bulletin. Her presentation appears as **Annex 4**.

IV. COUNTRY PRESENTATIONS

5. The Consultation took note of the presentations (Annexes 5–13) made by the representatives from the ASEAN Member States (AMSs), namely: Brunei Darussalam, Cambodia, Indonesia, Lao PDR, Malaysia, Myanmar, Philippines, Singapore, Thailand, and Viet Nam. The presentations of the respective countries include the statistics on fisheries and aquaculture production during 2015–2020, progress and issues on their respective national fishery statistics systems and submission of statistics to SEAFDEC, and fish processing and fish trade statistics in 2015–2020.

V. NEW AND UPDATED GLOBAL FRAMEWORKS RELATED TO FISHERY STATISTICS

- 6. The Consultation took note of the presentation made by the Senior Fisheries Officer (Statistics) of FAO, *Ms. Stefania Vannuccini* on the new and updated global frameworks related to fishery statistics (**Annex 14-15**). She described the current global status and statistics of fisheries with emphasis on the critical role of statistics and main issues on data collection. Her presentation also highlighted the objectives and works of the Coordinating Working Party on Fishery Statistics (CWP) particularly the development and compilation of the "CWP Handbook on Fishery Statistical Standards," with an improved online version which would be available soon. She also presented the other important efforts of the CWP, which include the revision of the International Standard Statistical Classification of Aquatic Animals and Plants (ISSCAAP), preliminary categorization of aquaculture farming methods, endorsement of the revised International Standard Classification of Fishing Vessels (ISSCFV), and establishment of five Task Groups as the intersessional work of CWP. She also underscored that new and effective ways of collecting data, monitoring targets, and measuring progress are significant factors in the success of the SDGs, and FAO as the custodian of four SDG indicators under Goal 14 has been developing different capacity building activities to support countries in particular for indicator 14.4.1.
- 7. During the discussion, *Ms. Stefania Vannuccini* also informed the Consultation about the activities of the FAO Fisheries and Aquaculture Division in relation to the celebration of the International Year of Artisanal Fisheries and Aquaculture in 2022 (IYAFA 2022), including in addressing the issues on insufficient data and information on small-scale fisheries. She added that FAO has been collaborating with WorldFish and Duke University for the conduct of the study "Illuminating Hidden Harvests" which assesses the contributions, impacts, and drivers of small-scale fisheries globally, and explores deeper into the policy-making processes and empowerment of fishing communities, and that the study will be published in 2022.
- 8. In response to the query whether there are countries that adopt the bottom-top method of data collection (*e.g.*, fishers report their catch to the government on a daily basis), *Ms. Vannuccini* mentioned that fishers in some countries are using electronic gadgets, including tablets, computers and smartphone apps to report capture fishery data by species also on a daily basis as well as some countries are adopting other technologies including vessel monitoring system (VMS). However, she also mentioned that the adoption of such modern technologies is still rather limited. Providing additional information, the representative from SEAFDEC indicated that SEAFDEC has been promoting the community-based fisheries management as means of improving data collection from small-scale and inland fisheries.

VI. DISCUSSION

- 6.1 Revision of the "Regional Framework for Fishery Statistics of Southeast Asia" and "Explanatory Notes of the Fishery Statistical Bulletin of Southeast Asia" (general parts)
- 9. The Consultation took note of the proposed revision of the general parts of the "Regional Framework for Fishery Statistics of Southeast Asia" and "Explanatory Notes of the Fishery Statistical Bulletin of Southeast Asia" (**Annex 16**) as presented by *Ms. Saivason Klinsukhon*.
- 10. After the discussion, the Consultation agreed with the revised parts of the Regional Framework for Fishery Statistics of Southeast Asia and Explanatory Notes of the Fishery Statistical Bulletin of Southeast Asia (**Annex 17**) which include the use of exchange rate of the International Monetary Fund (IMF) for the conversion of national currencies to USD, and the changes in geographical marine sub-areas of Brunei Darussalam, Malaysia, and Myanmar. The concerned countries were therefore requested to provide their respective maps indicating the new marine sub-areas to the SEAFDEC Secretariat.

6.2 Regional Compilation of Fish Processing Statistics

11. The Consultation noted the proposed inclusion of fish processing statistics in the Fishery Statistical Bulletin (**Annex 18**) as presented by *Ms. Saivason Klinsukhon*, and acknowledged the information shared by the AMSs on the availability of their respective data on the number of processing establishments and volume of production by processed commodities (**Annex 19**).

12. After the discussion, the Consultation agreed to the corresponding revised text to be incorporated in the Regional Framework, and the Table to be used for compiling the statistics on fish processing (**Annex 20**) from the AMSs in the future.

6.3 Regional Compilation of Fish Trade Statistics

- 13. After noting the proposed compilation of the fish trade statistics in the Fishery Statistical Bulletin of Southeast Asia (**Annex 21**) as presented by *Ms. Saivason Klinsukhon*, the respective AMSs provided information on their top 15 exported and imported commodities (**Annex 22**). Considering that the AMSs have different priority commodities for trade, each AMS should be able to report their respective priority commodities instead of reporting the regional common commodities.
- 14. After the discussion, the Consultation agreed to the corresponding revised text to be incorporated in the Regional Framework, and the Tables to be used for compiling the statistics on fish trade (Annex 23).
- 15. With regard to the table on "Exports by Commodities" and "Imports by Commodities," the Consultation was informed that FAO is currently compiling the statistics from countries using the "Form for reporting statistics on international trade of fishery and aquaculture commodities (FISHSTAT-FTR)." In this connection, the AMSs asked SEAFDEC to communicate with FAO to share the data of the countries that provided the required statistics to FAO.

VII. CONCLUSION AND RECOMMENDATIONS

- 16. After noting that this is the first in the series of Consultations aimed at harmonizing the Regional Framework, this Consultation acknowledged that subsequent consultations would be organized in the following years to address other issues relevant to revision of the Regional Framework, and that the revised Regional Framework would be submitted to the SEAFDEC Council for approval.
- 17. Moreover, after this Consultation, the AMSs are requested to try filling up the Tables using the data available in their respective countries, and if problems are encountered, this could be raised during the next Consultation for further discussion.
- 18. The Consultation also raised the following specific recommendations for improving the Regional Framework which would be discussed during the future Consultations:
 - Updating of the definition of terms by the respective AMSs, *e.g.* small-scale fisheries (as suggested by Thailand)
 - Categorization of fish workers and fish farmers as "national workers" and "foreign workers" (as suggested by SEAFDEC)
 - Expansion of statistics on ornamental fishes to cover additional species, *e.g.* ornamental aquatic plants (as suggested by Malaysia)
 - Categorization of inland fishing areas (04) by habitats (as suggested by Cambodia), but the availability of data from other concerned AMSs should be considered
 - Inclusion of data on per capita fish consumption of the respective AMSs (as suggested by Cambodia)
- 19. With regard to updating the national focal persons on fishery statistics, SEAFDEC would send letters to Myanmar, Malaysia, and Philippines requesting their respective new nominations, while Brunei Darussalam, Indonesia, and Singapore would inform SEAFDEC on the name and contact details of their respective new national focal persons.

VIII. CLOSING OF THE CONSULTATION

20. The SEAFDEC Deputy Secretary-General, *Mr. Koichi Honda*, expressed appreciation to all participants for sharing their views and recommendations during the discussion. He expressed the hope that revising the Regional Framework would contribute to the improvement of statistics not only for compilation by SEAFDEC at the regional level but also for the respective AMSs. Furthermore, he looked forward to having closer collaboration and cooperation between SEAFDEC and the AMSs throughout the series of



Consultations in the future. He then declared the Consultation closed. His Closing Remarks appears as Annex 24.

LIST OF PARTICIPANTS

Brunei Darussalam

Noor Dafinah Haji Jelani (Mrs.)

Senior Fisheries Office

Department of Fisheries, Brunei Darussalam

Nur Diyana Besar (Ms.)

Fisheries Officer

Department of Fisheries, Brunei Darussalam

Department of Fisheries, Ministry of Primary

Resources and Tourism Tel/Fax: +673 8181727

E-mail: noordafinah.jelani@fisheries.gov.bn

Muara Fisheries Complex, Spg 287-53, Jln Peranginan Pantai Serasa, Muara BT1728, Brunei Darussalam

Tel/Fax: +673 277 0066

E-mail: nurdiyana.besar@fisheries.gov.bn

Cambodia

Dr. Bunthang Touch

Deputy Director of Inland Fisheries Research and

Development Institute

186 Preah Norodom Blvd., Sankat Tonle Bassac, Khan

Chamcar Mon, Phnom Penh Capital, Cambodia.

Tel/Fax: +855 78 206 917

E-mail: bunthangtouch@gmail.com

Hem Rady

Chief of International Cooperation and Fishery Statistics Division of Department of Planning,

Finance and International Cooperation

186 Preah Norodom Blvd., Sankat Tonle Bassac, Khan

Chamcar Mon, Phnom Penh Capital, Cambodia.

Tel/Fax: +855 23 215 470 E-mail: hemrady@yahoo.com

Indonesia

Hendri Kurniawan

Head of Sub Division for Regional Cooperation, Bureau of Public Relations and Foreign

Cooperation

Ministry of Marine Affairs and Fisheries (MMAF) Mina Bahari 1 Building, Jl. Medan Merdeka

Tim. No.16, Gambir Jakarta 10110, Indonesia

Tel/ Fax: +62 21 3519070 ext. 7510 E-mail: Hendrikur16@gmail.com

Alza Rendian

Cooperation Analyst, Bureau of Public Relations

and Foreign Cooperation

Ministry of Marine Affairs and Fisheries (MMAF) Mina Bahari 1 Building, Jl. Medan Merdeka

Tim. No.16, Gambir Jakarta 10110, Indonesia

Tel/ Fax: +62 21 3519070 ext. 7510 E-mail: alzarendian@gmail.com

Krisna Fery Rahmantya

Statistic Officer

Center for Data Statistic and Information, Ministry of

Marine Affairs and Fisheries, Indonesia Mina Bahari Building II, 16th Floor, Jl Medan Merdeka Timur No 16, Central Jakarta, Indonesia

Tel/ Fax: +62 21 3519070 E-mail: krisnafr@gmail.com

Rennisca Ray Damanti (Ms.)

Fishery Statistic Officer

Center for Data Statistic and Information, Ministry of

Marine Affairs and Fisheries, Indonesia Mina Bahari Building II, 16th Floor, Jl Medan Merdeka Timur No 16, Central Jakarta, Indonesia

Tel/ Fax: +62 21 3519070 E-mail: rennisca@kkp.go.id Rosna Malika (Ms.)

Statistic Officer

Center for Data Statistic and Information, Ministry of

Marine Affairs and Fisheries, Indonesia Mina Bahari Building II, 16th Floor, Jl Medan Merdeka Timur No 16, Central Jakarta, Indonesia

Tel/ Fax: +62 21 3519070 E-mail: alka.rosna@gmail.com

Sitti Hamdiyah (Ms.)

Coordinator for Regional and Multilateral

Cooperation

Bureau of Public Relations and Foreign Cooperation,

MMAF Indonesia

Mina Bahari Building II, 16th Floor, Jl Medan Merdeka Timur No 16. Central Jakarta, Indonesia

Tel/ Fax: +62 21 3519070 E-mail: sh.diyah@gmail.com

Rikrik Rahadian

Statistic Officer, Center for Data Statistic and Information, Ministry of Marine Affairs and

Fisheries, Indonesia

Mina Bahari Building II, 16th Floor, Jl Medan Merdeka Timur No 16, Central Jakarta, Indonesia

Tel/ Fax: +62 21 3519070

E-mail: rikrik.rahadian@kkp.go.id, rikrik.rahadian@gmail.com

Christina Eva Marta

Junior Planner

Ministry of Marine Affairs and Fisheries, Republic of

Indonesia

Mina Bahari Building III, level 14, Jl. Medan Merdeka

Timur No.16, Central Jakarta 10110, Indonesia

Tel/ Fax: +62 21 3519070

E-mail: christinaevamartha@gmail.com

Aulia M Khatami

Foreign Cooperation Analyst, DG of

Competitiveness

Mina Bahari Building III, 15th Floor, Jl Medan Merdeka Timur No 16, Central Jakarta, Indonesia

Tel/ Fax: +62 21 3519070

E-mail: kerjasama.pds@gmail.com

Muhammad Febrianoer

Cooperation Analyst, DG of Capture Fisheries.

Mina Bahari Building II, 14th Floor, Jl Medan Merdeka Timur No 16, Central Jakarta, Indonesia

Tel/ Fax: +62 21 3519070 E-mail: mfebrianoer@kkp.go.id

Dian Sukmawan

Aquaculture Analyst, DG of Aquaculture

Mina Bahari Building IV, 8th Floor, Jl Medan Merdeka Timur No 16, Central Jakarta, Indonesia

Tel/ Fax: +62 21 3519070

E-mail: diansukmawan@gmail.com

Ida Bagus Nyoman Suryana

Policy Analyst, DG of Aquaculture

Mina Bahari Building IV, 8th Floor, Jl Medan Merdeka Timur No 16, Central Jakarta, Indonesia

Tel/ Fax: +62 21 3519070 E-mail: ida.suryana@kkp.go.id

Lao PDR

Vannaphar Thammajedy

Deputy Director of Planning and Cooperation Division

Department of Livestock and Fisheries Ministry of

Agriculture and forestry Lao PDR Tel/Fax: (+856-20) 55606866 E-mail: vannaphar@gmail.com

Malaysia

Mdm Aishah binti Haji Yusoff

Head of Data Collection Section

Department of Fisheries Malaysia, Ministry of Agriculture and Food Industries, Level 2, Tower 4G2, Wisma Tami, Precint 4, Federal Government Administrative Centre, 62628 Putrajaya, Malaysia Tel/Fax: 03-88704209/0388891195

E-mail: aishah@dof.gov.my

Albert Apollo Chan

Fisheries Officer, Department of Fisheries, Malaysia

Department of Fisheries Malaysia, Ministry of Agriculture and Food Industries, Level 2, Tower 4G2, Wisma Tani, Precint 4, Federal Government Administrative Centre, 62628 Putrajaya, Malaysia

Tel/Fax: 0388704330 E-mail: albert@dof.gov.my

Syed Yusuf bin Wan Drahman

Fisheries Officer, Department of Fisheries, Malaysia

Wisma Tani, Putrajaya, Malaysia

Tel/Fax: 0388704335

E-mail: syedyusuf@dof.gov.my

Myanmar

Dr. Kyaw KyawDeputy Director

Office No.36, Naypyitaw Tel/Fax: 95-9-23189720 E-mail: kyaw.72@gmail.com

Nyo Nyo Thant (Ms.)Deputy Fishery Officer
Department of Fisheries

Bayint Naung Road, West Gyogone, Insein Township,

10 Miami st. Cubao, Quezon City, Philippines

Yangon, Myanmar.

Tel/Fax: 09175401245

Tel/Fax: + 95 9 798173050 E-mail: nyo151@gmail.com

Philippines

Reinelda Adriano (Ms.)

Chief Statistical Specialist, Fisheries Statistics Division, Philippine Statistics Authority (PSA)

E-mail: rp_adriano@yahoo.com, r.adriano@psa.gov.ph

Venus Flores Amadeo (Ms.)

Planning Officer II

Fisheries Planning and Economics Division Bureau of Fisheries and Aquatics Resources (BFAR) Avenue, Quezon City, Philippines

Avenue, Quezon City, I imppines

Tel/Fax: +639070752178

E-mail: vamadeo@bfar.da.gov.ph

Singapore

Gwyneth Tey (Ms.)

Director of Joint Policy & Planning Division, Singapore Food Agency 52 Jurong Gateway Road #14-01 Singapore 608550

Fisheries Building Complex, BPI Compound, Visayas

Tel/Fax: +6805 2526

E-mail: Gwyneth_TEY@sfa.gov.sg

Yeo Hui Yi (Ms.)

Manager of Joint Policy & Planning Division, Singapore Food Agency 52 Jurong Gateway Road #14-01 Singapore 608550

Tel/Fax: +6805 2795

E-mail: YEO_Hui_Yi@sfa.gov.sg

Thailand

Praewpan Kongprakhon (Miss)

Statistician, Senior Professional Level

50 Department of Fisheries, Kasetsart University Kampus, Paholyothin Rd, Chatuchak, Bangkok,

Thailand, 10900 Tel/Fax: 0814545092

E-mail: praewpank@yahoo.com

Phakmanee Sengthin (Miss) Economist, Practitioner Level 50 Department of Fisheries, Kasetsart University Kampus, Paholyothin Rd, Chatuchak, Bangkok,

Thailand, 10900 Tel/Fax: 025613371

E-mail: sup_911@hotmail.com

Viet Nam

Le Trung Kien

Director of Fisheries Information Center-

the head of Delegations

No 10 Nguyên Cong Hoan stress, Ba Dinh district, Ha

Noi, Viet Nam

Tel/Fax: +84919702168 E-mail: ltkien@mard.gov.vn

Nguyễn Thị Kim Cúc (Mrs.)

Officer of Fisheries Information Center

No 10 Nguyên Cong Hoan stress, Ba Dinh district, Ha

Noi. Viet Nam

Tel/Fax: +84915112506

E-mail: cucntk.tcts@mard.gov.vn, tuancuctx@gmail.com

Vu Van Tam

Officer of Capture Fisheries Department

Department of Capture fisheries

Directorate of Fisheries

Ministry of Agriculture and Rural Deverlopment

No 10 Nguyên Cong Hoan stress, Ba Dinh district, Ha

Noi, Viet Nam Tel/Fax: 0386539258

E-mail: bgvantam@gmail.com,

tamvv.tcts@mard.gov.vn

Nguyen Vu Mai Anh (Ms.)

Officer of Aquaculture Department

Directorate of Fisheries

No 10 Nguyên Cong Hoan stress, Ba Dinh district, Ha

Noi, Viet Nam

Tel/Fax: +84979726348

E-mail: anhnvm.tcts@mard.gov.vn, nvmaianh@gmail.com

Nguyen Thi Hong Nhung (Ms.)

Officer of Science, Technology, and International

Cooperation Department

No 10 Nguyên Cong Hoan stress, Ba Dinh district, Ha

Noi, Viet Nam

Tel/Fax: +84915977227

E-mail: nhung.doa@gmail.com

ORGANIZATIONS

FOOD AND AGRICULTURE ORGANIZATION OF THE UNITED NATIONS (FAO)

Stefania Vannuccini (Ms.)

Senior Fisheries Officer (Statistics)

Room F-202, Viale delle Terme di Caracalla 00153

Rome Italy

Tel: +39 06570 54949 Fax: +39 06570 5276

E-mail: Stefania.Vannuccini@fao.org

SEAFDEC SECRETARIAT

Malinee Smithrithee (Mrs.) P.O. Box 1046, Kasetsart Post Office

Secretary-General and Chief of Bangkok 10903, Thailand SEAFDEC/TD Tel: + 66 2940 6326 Ext.117

Fax: +66 2940 6336 E-mail: sg@seafdec.org

Koichi HondaTel: + 66 2940 6326 Ext.104

Deputy Secretary-General and Deputy Chief

E-mail: dsg@seafdec.org

of SEAFDEC/TD

of SEAFDEC/TD

Masanami IzumiTel: + 66 2940 6326 Ext.115Special AdvisorE-mail: izumi@seafdec.org

Worawit Wanchana (Dr.)

Policy and Program Coordinator

Tel: + 66 2940 6326 Ext.110

E-mail: worawit@seafdec.org

Nualanong Tongdee (Ms.) Tel: + 66 2940 6326 Ext.106 Information Program Coordinator E -mail: nual@seafdec.org

Takatsugu KudohTel: + 66 2940 6326 Ext.111Assistant Project ManagerE -mail: atfm@seafdec.org

for the Japanese Trust Fund Programs

Pattaratjit Kaewnuratchadasorn (Ms.) Tel: + 66 2940 6326 Ext.124 Senior Policy Officer E -mail: pattaratjit@seafdec.org

Virgilia T. Sulit (Ms.)

Fisheries Technical Officer

Tel: + 66 2940 6326 Ext.103

E -mail: sulit@seafdec.org

Saivason Klinsukhon (Ms.) Tel: + 66 2940 6326 Ext.116 Senior Information Officer E -mail: saivason@seafdec.org

Sawitree Chamsai (Ms.) Tel: + 66 2940 6326 Ext.121 Policy Officer E -mail: sawitree@seafdec.org

Shiela V. Chumchuen(Ms.)Tel: + 66 2940 6326 Ext.102
Technical writer/editor
E -mail: shiela@seafdec.org

Satana Duangsawasdi Tel: + 66 2940 6326 Ext.114 Information Officer II E -mail: satana@seafdec.org

Sunutta Pudtal (Ms.)

Tel: + 66 2940 6326 Ext.125

Information Officer III

E -mail: sunutta@seafdec.org

Witsarut Choseng

Tel: + 66 2940 6326 Ext.122

Program Officer

E -mail: witsarut@seafdec.org

TRAINING DEPARTMENT (TD)

Isara Chanrachkij

Project Planning and Management Division

Head

P.O. Box 97, Phrasamutchedi Post Office

Samut Prakan 10290 Thailand Tel: + 66 2425 6100 Ext. 140

Fax: +66 2425 6110

E -mail: isara@seafdec.org

Research Officer

Dr. Taweekiet Amornpiyakrit Tel: + 66 2425 6100 Ext. 189

Special Departmental Coordinator (SDC)

E -mail: taweekiet@seafdec.org

Namfon Imsamran (Ms.)

Tel: + 66 2425 6100 Ext. 117
Information Technology Officer

E -mail: namfon@seafdec.org

Yanida Suthipol (Ms.) Tel: + 66 2425 6100 Ext. 115 Information Technology Officer E -mail: yanida@seafdec.org

Siriporn Pangsorn (Ms.)Tel: + 66 2425 6100 Ext. 142
Fishing Ground Information Scientist
E -mail: psiriporn@seafdec.org

2 main pompone someonos

Woraluk Meesomwat (Ms.)

Fisheries Database Developer

Tel: + 66 2425 6100 Ext. 144

E -mail: woraluk@seafdec.org

Suwanee Sayan (Ms.) Tel: + 66 2425 6100 Ext. 187 Senior Program Officer E -mail: suwanee@seafdec.org

AQUACULTURE DEPARTMENT (AQD)

Stephen Alayon Tigbauan Main Station (TMS)

Head of Library and Data-Banking Services Tigbauan 5021, Iloilo, Philippines

Tel/Fax: +63 33 5118878

E-mail: sbalayon@seafdec.org.ph

MARINE FISHERY RESOURCES DEVELOPMENT AND MANAGEMENT DEPARTMENT (MFRDMD)

Mohammad Faisal Md. Saleh Marine Fishery Resources Development and

Management Department (MFRDMD)
Taman Perikanan Chendering, 21080 Kuala

terengganu, Terengganu, Malaysia.

Tel: +60 9617 55940 Fax: +60 9617 5136

E-mail: mohd_faisal@seafdec.org.my

INLAND FISHERY RESOURCES DEVELOPMENT AND MANAGEMENT DEPARTMENT (IFRDMD)

Arya Nugraha Inland Fisheries Resources Development and

Staff of Data Centre Unit Management Department (IFRDMD)

Jalan Beringin No. 8

Mariana, Palembang, Indonesia

Tel: +62 711 7537194 Fax: +62 711 7537205

E-mail: aarryyaanugraha@gmail.com

BJ Habibie Inland Fisheries Resources Development and

Staff of Administration and Financial Section Management Department (IFRDMD)

Jalan Beringin No. 8

Mariana, Palembang, Indonesia

Tel: +62 711 7537194 Fax: +62 711 7537205

E-mail: Bjusufhabibie97@gmail.com

OPENING REMARKS

Mr. Koichi Honda, SEAFDEC Deputy Secretary-General

Representatives from the ASEAN Member States, Representative from Food and Agriculture Organization of the United Nations My colleagues from SEAFDEC Secretariat and Departments, Ladies and Gentlemen, Good Morning!

First of All, I would like to welcome all of you to the "First Regional Technical Consultation on Fishery Statistics and Information in Southeast Asia." This Consultation is the first in a series of Consultations that will be organized by SEAFDEC with the aim of revising the "Regional Framework for Fishery Statistics of Southeast Asia." It is fortunate that although this RTC has been postponed from the original schedule in July due to the COVID situation in Thailand, but the restriction measures of the Government has recently been released for some activities, and thus we can have this RTC organized today.

The "Regional Framework for Fishery Statistics of Southeast Asia" was developed more than a decade ago and used by SEAFDEC as basis for compilation of fishery statistics from ASEAN Member States and publishing a Regional Statistics Bulletin annually. However, as there have been subsequent development of new statistics standards at the global level by FAO, as well as the needs to improve regional compilation of fishery statistics, there becomes a need for SEAFDEC and countries in the region to improve the Regional Statistics Framework correspondingly.

It is therefore a task for all of you here, to share your views and suggestions, and to help us improve the Statistics Framework to meet with multi-fold objectives — one is to serve as the minimum requirement for countries in developing or improving national statistics system in harmonization with global and regional norms and standards that could help facilitate sharing and exchanging of data among countries; and another objective to serve as framework or skeleton for SEAFDEC in compiling annual fishery statistics data from countries in the future.

Although this Consultation has to be organized online, I really hope that you can thoroughly go through discussions under several topics and come up with clear direction for the future works. Without taking too much time, I would like to declare this Regional Technical Consultation open.

Thank you so much, have a good day!

AGENDA

- Agenda 1. Opening of the Consultation by Deputy Secretary-General
- Agenda 2. Background, Objectives and Arrangements of the Consultation
- Agenda 3. Introduction on Revision of the Regional Framework for Fishery Statistics of Southeast Asia
- Agenda 4. Country Presentations
 - Brunei Darussalam
 - Cambodia
 - Indonesia
 - Lao PDR
 - Malaysia
 - Myanmar
 - Philippines
 - Singapore
 - Thailand
 - Viet Nam
- Agenda 5. New and Updated Global Frameworks Related to Fishery Statistics
- Agenda 6. Discussion
 - 6.1 Revision of the "Regional Framework for Fishery Statistics of Southeast Asia" and "Explanatory Notes of the Fishery Statistical Bulletin of Southeast Asia" (general parts)
 - 6.2 Regional Compilation of Fish Processing Statistics
 - 6.3 Regional Compilation of Fish Trade Statistics
- Agenda 7. Conclusion and Recommendations
- Agenda 8. Closing of the Consultation by Deputy Secretary-General

REVISION OF REGIONAL FRAMEWORK FOR FISHERY STATISTICS OF SOUTHEAST ASIA

I. BACKGROUND

SEAFDEC has been undertaking initiatives in compiling fishery statistics from the Member Countries bordering the South China Sea Areas since 1978. Harmonization of data is an important issue in order to facilitate compilation and exchange of fishery statistics at various levels, i.e. regional and international levels. To facilitate such compilation and exchange of statistics, SEAFDEC developed the "Regional Framework for Fishery Statistics of Southeast Asia", i.e. to harmonize "standard definitions and classifications" with the international standards, and on "area of coverage" and "statistical usage" to be consistent with the areas of competence of SEAFDEC. The Framework has been using for the compilation of fishery statistics from the Southeast Asian countries to SEAFDEC since 2008. While the Framework of Fishery Statistics of Southeast Asia would be beneficial to the countries as this could be used as a guide to facilitate a long-term improvement of their fishery statistics at the national level; the Framework is also envisaged to serve as a comprehensive guide on the "Minimum Requirement" for the Southeast Asian in the development/improvement of national fishery statistics to support sustainable fisheries management and policy planning. In addition, as the Framework is harmonized with the international standards, classifications and definitions, it would also be used as a coordinated structure to facilitate the compilation and sharing statistics and information from Member Countries and contribute to the analysis fishery statistics and information in order to provide a clearer picture on the fishery sector at the regional and global levels.

Nevertheless, after 2008, there are still more development of new standards by the FAO Coordinating Working Party (CWP) on Fishery Statistics. In August 2017, SEAFDEC organized the "Regional Technical Consultation (RTC) on Fishery Statistics and Information in Southeast Asia", where the Southeast Asian countries were updated with the recent development by the CWP of new global frameworks related to fishery statistics. During the RTC, the initial recommendations were provided to the participants on the new CWP standards. It was agreed that after the adoption of the new CWP standards (*i.e.* at the 26th Session of the Coordinating Working Party (CWP) on Fishery Statistics in 2019), SEAFDEC should organize a meeting among the members of the ASEAN Network on Fishery Statistics to revise the Regional Framework for Fishery Statistics of Southeast Asia. Other areas for improving regional fishery statistics were also discussed and agreed upon during the RTC, *e.g.* inclusion of statistics on fish trade and fish processing.

SEAFDEC therefore proposed during the SEAFDEC Program Committee at its 42nd Meeting in 2019, and the SEAFDEC Council at its 52nd Meeting in 2020 for revision of the Regional Framework for Fishery Statistics of Southeast Asia, the proposal of which was supported by the SEAFDEC Council.

II. REVISION OF THE REGIONAL STATISTICS FRAMEWORK

In line with the recommendations for revision of the Regional Framework for Fishery Statistics of Southeast Asia as suggested by the RTC in 2017 which was subsequently supported by the SEAFDEC Council, SEAFDEC plans organize a series of RTCs with the participation of representatives from the ASEAN Member States and representative from FAO to gather views/inputs for revision of the Regional Framework for Fishery Statistics of Southeast Asia, as well as to discuss some areas for improvement/incorporation in the Fishery Statistics Bulletin produced by SEAFDEC with data inputs from the AMSs.

The content of the Regional Framework for Fishery Statistics of Southeast Asia, <u>with issues for possible</u> revision shown in underlined text, are as follows:

- I Background and Importance
- II Purpose and Usage
 - 2.1 Minimum Requirement for Fishery Statistics of Southeast Asia
 - 2.2 Framework of Inputs for the Development of International Norms and Standards
 - 2.3 Facilitate Sharing of Fishery Information
- III Coverage
 - 3.1 Statistics Coverage



3.2 Geographical Coverage

- 3.3 Fishery Structure and Sub-sectors
 - 3.3.1 Statistics on Capture Fisheries
 - 3.3.1.1 Marine Capture Fishery
 - Coverage and Definition
 - Marine Capture Production
 - Production in quantity
 - o Production in value
 - o Production by species
 - Production by type of fishing gear
 - Fishing vessels
 - Fishing units

3.3.1.2 Inland Capture Fishery

- Coverage and Definition
- Inland Capture Production
 - Production in quantity
 - Production in value
 - o Production by species
 - o Production by type of water bodies
 - Production by type of fisheries

3.3.2 Statistics on Aquaculture

- Coverage and Definition
- Aquaculture Production
 - o Production in quantity
 - Production in value
 - o Production by culture environment
 - Production by species
 - o <u>Production by methods of culture (e.g. ponds and tanks, enclosures and pens, cages, etc.)</u>
 - Production by species of ornamental fishes
 - o Artificial seed production
 - o Aquaculture unit
 - Area under culture

3.3.3 Statistics on Fishers and Fish Farmers

- Coverage and Definition
- <u>Classification of fishers and fish farmers</u> (full-time, part-time, occasional)
- Number of fishers and fish farmers by gender

3.3.4 Statistics on Fish Price

- Coverage
- Definition of Price
- Unit of Price

3.3.5 Statistics on Fish Processing

- Coverage
- Classification and Definition
- Counting principles for the number of processing establishments
- Ouantity

3.3.6 Statistics on Fish trade (export and import)

- <u>Coverage</u>
- Classification and Definition
- Quantity and Value

IV List of Appendices

- 1. Classification of Fishing Areas (based on FAO Major Fishing Areas as adopted in 2015)
- 2. Classification of Small-scale and Commercial Fisheries
- 3. <u>List of Aquatic Animals and Plant (based on International Standard Statistical Classification of Aquatic Animals and Plants (ISSCAAP) will be adopted in 2020 or 2021)</u>

- 4. <u>Classification of Fishing Gears (based on International Standard Statistical Classification of Fishing Gear (ISSCFG) (adopted by 25CWP in 2016))</u>
- 5. <u>Classification of Fishing Vessels (based on International Standard Statistical Classification of Fishery Vessels (ISSCFV))</u>
- 6. <u>Classification of Aquaculture and Capture Fisheries Practices (the updated version will be adopted in 2020 or 2021)</u>
- 7. <u>Classification of Fishers and Fish Farmers (based on ISCO-88 International Standard Classification of Occupations)</u>
- 8. Classification of Fishery Commodities for Export and Import Statistics (based on International Standard Statistical Classification on Fishery Commodity (version: July 2019))

The Series of Regional Technical Consultation on Fishery Statistics and Information

The series of RTC	Topics
The 1st RTC	Revision of the Regional Framework for Fishery Statistics of Southeast
	Asia
	Background and Importance
	 Purpose and Usage
	- Minimum Requirement for Fishery Statistics of Southeast
	Asia
	- Frameworks of Inputs for the Development of International
	Norms and Standards
	- Facilitate Sharing of Fishery Information
	• Coverage
	- Statistical Coverage
	Geographical CoverageStatistics on Fish Processing
	- Statistics on Fish Processing Coverage and Classification
	Fish Processing Establishment and Production
	- Statistics on Fish trade
	Coverage and Classification
	Export of Fishery Commodities
	➤ Import of Fishery Commodities
	Data Source
	Explanatory Notes of the Fishery Statistical Bulletin of Southeast Asia (general part)
	General Notes
	- Data Sources
	- Incomplete Data
	- Time Reference
1	- Unit of Measurement
The 2 nd RTC	Revision of the Regional Framework for Fishery Statistics of Southeast
	Asia (possible to separate two RTCs)
	Marine Capture Production
	Inland Capture Production
	Aquaculture
	• Fish and Fish Farmers
TI ON DIEG	Producer Price
The 3 rd RTC	Finalizing the revision of Regional Framework
	Monitoring the new questionnaires

III. WORKPLAN AND TIMEFRAME


		2020)		20	21			20	22			20	23			20	24	
Activity	2	3	4	1	2	3	4	1	2	3	4	1	2	3	4	1	2	3	4
• Seeking support on the proposed revision of Regional Framework of Fishery Statistics of Southeast Asia at the 52CM																			
The First RTC to gather inputs for revision of the Regional Framework of Fishery Statistics of Southeast Asia and Harmonization of Questionnaires of Statistics																			
• The Second RTC to gather inputs for revision of Regional Framework of Fishery Statistics of Southeast Asia and Harmonization of Questionnaires of Statistics																			
 Accommodating inputs for development of revised draft Regional Framework of Fishery Statistics of Southeast Asia 																			
• The Third RTC for Revision of Regional Framework of Fishery Statistics of Southeast Asia and Harmonization of Questionnaires and Mechanism for Reporting of Statistics																			
Seeking approval and endorsement of the revised Regional Framework of Fishery Statistics of Southeast Asia by the Council																			
Publishing of the Revised Regional Framework of Fishery Statistics of Southeast Asia																			


IV. REQUIRED CONSIDERATION BY THE CONSULTATION

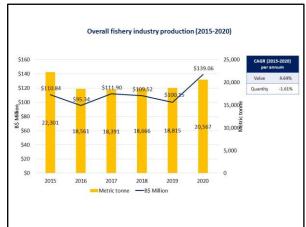
Consultation is requested to:

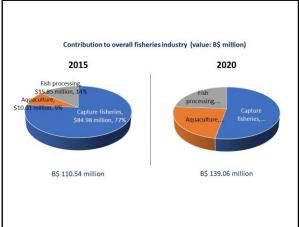
- 1. Provide suggestions and recommendations for improving the Regional Framework for Fishery Statistics of Southeast Asia; and
- 2. Take note the workplan and timeframe on the revision of Regional Framework for Fishery Statistics of Southeast Asia.

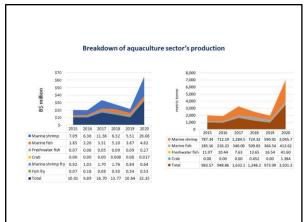
COUNTRY PRESENTATION: BRUNEI DARUSSALAM









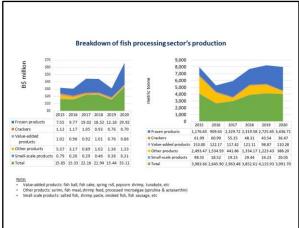


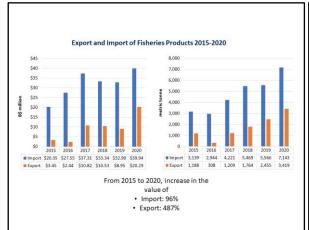

















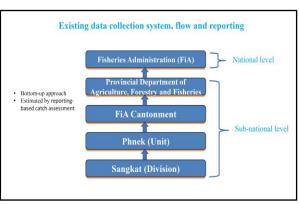


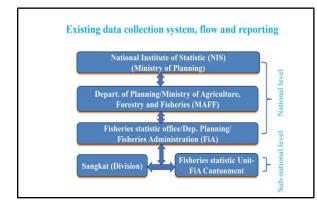
COUNTRY PRESENTATION: CAMBODIA




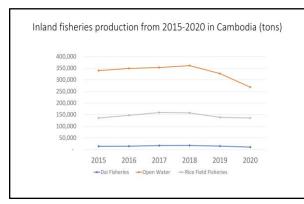
Outline Status and trend on fisheries and aquaculture Issues on national fisheries statistics systems Suggestion and recommendations National statistics on fish processing National statistics on fish trade (export and import) Collaboration among AMSs and international/regional organization on fisheries statistics

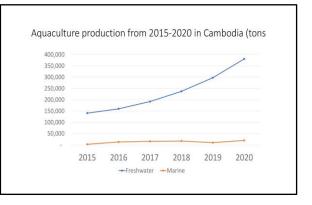




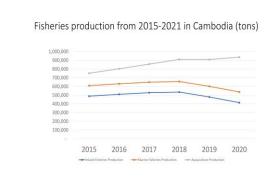










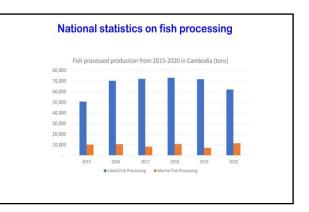


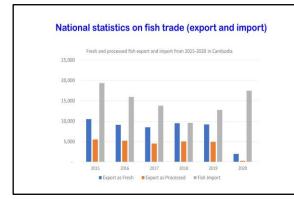
Issues on national fisheries statistics systems

- Database
- Data on fisher (full time, part time and occasional?), fish price/value, and fish
- · The existing data collection system is estimated by reporting-based catch
- · Data collection, data flow and reporting are take time
- · Lack of financial support and expertise

Suggestion and recommendations

- · Standardized database
- Need to update of # of fisher (full time, part time and occasional), fish price/value, and fish consumption
- Catch assessment of inland and marine fisheries need to be conducted to complement the existing system
- · Expertise and financial support should be supported
- Build capacity to FiA Cantonment staffs, FiA Unit and Sangkat Officers.





Forms of Export of Inland Fish and Fishery Products of Cambodia

The inland fish and fishery products of Cambodia are exported in three different forms:

1. Chilled fish are exported via land using trucks or cars

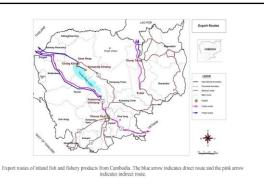
- Live freshwater species are exported using cages hig boats via water-ways.
 High-value live fish and some fish products are exported via air (international airport in Phnom Penh)

Inland Landing Site and Routs

- Chong Khneas and Kampong Khleang in Siem Reap and Kampong Chhnang Province for export to Thailand via Poipet
- Viet Nam via Phnom Penh, and
 Kratie for export to Lao PDR (and then to Thailand) via Stung Treng.

- Marine Landing Site and Routs

 131 landing sites including (69 in Sihanoukville, 55 in Koh Kong, four in Kampot, three in Kep)
 - · Frozen products were exported through Sihanoukville seaport



ISSUES ON FISHERIES TRADE

- Limited technical knowledge of producing commercially-important aquaculture species, particularly on addressing aquatic animal disease, resulting to low aquaculture production
- High cost of electricity for aquaculture intensification and fish processing facilities that generate low profit for fishers and fish processors
- Lack of control on the export and import of fishery products because of weak cross-border collaboration among key players in the country
- Sanitary and phytosanitary measures are not well integrated to production chains
- Laboratory testing and certification systems required by international markets are not well established Inadequate incentives for the private sector to enter commercial post-harvest activities
- Limited funds and equipment to support the management, research and extension activities, and conservation and protection of fishery resources
- Illegal, unreported, and unregulated (IUU) fishing still remain that leads to destroyed marine fishery resources, and several international markets prohibit importation of fish and fishery products from IUU fishing

Collaboration among AMSs and international/regional organization on fisheries statistics

- SEAFDEC
- MRC
- FAO
- EU
- World Bank

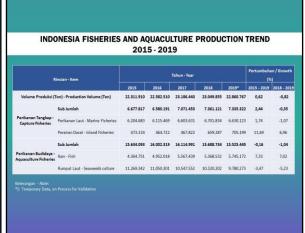
THANK YOU VERY MUCH FOR YOUR ATTENTION


COUNTRY PRESENTATION: INDONESIA







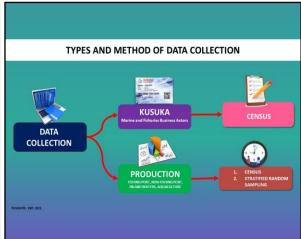


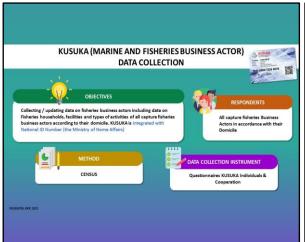


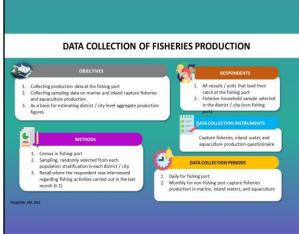


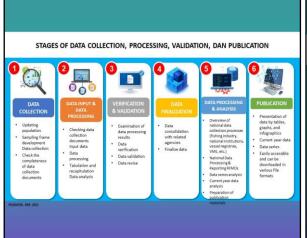


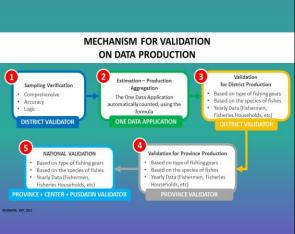


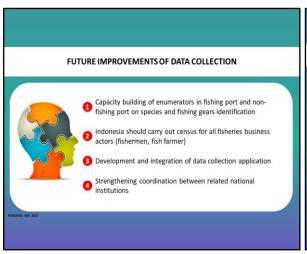


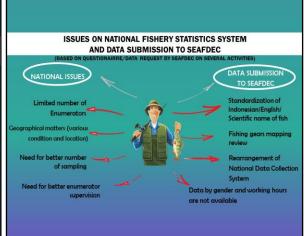












INPUTS FOR SEAFDEC STATISTICAL BULLETIN

Indonesia is in the position to observe the discussion intensively.

INPUTS FOR REVISION OF REGIONAL FRAMEWORK OF FISHERY STATISTICS PF SOUTHEAST ASIA

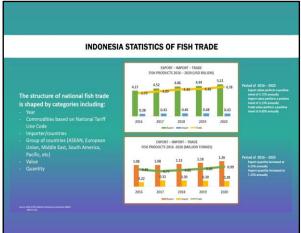
Following the outcomes of the 52nd SEAFDEC Council Meeting in 2020, all SEAFDEC Member Countries has approved the initiative to revise Regional Framework of Fishery Statistics in Southeast Asia including the timeline of the revision progress.

Since this is the First RTC of Fishery Statistics conducted by SEAFDEC, Indonesia is in the position to observe the discussion intensively. And as we are aware that SEAFDEC member countries has various capacity on the data collection, SEAFDEC has to consider those capacities, especially on fish processing and fish trade data.




The Volume of Fish Products 2015 - 2019 (Million tonnes) 2015 5.38 The data consists of the fish processed by the following methods: - Smoking - Canning - Oryring - Extraction - Fermentation - Chilling - Mincing(Surimi) - Others 2019 6.85 There is no data collection on product value at the processing level







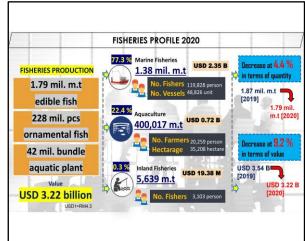






COUNTRY PRESENTATION: MALAYSIA





5-YEARS FISHERIES DATA

1. Marine fisheries

YEAR	NO.VESSEL	NO. FISHERMAN	(TONNES)	VALUE (USD' MILLION)
2016	53,190	132,305	1,574,447	2,456.13
2017	52,648	130,645	1,465,113	2,515.85
2018	52,556	128,148	1,452,862	2,803.71
2019	50,945	126,595	1,455,446	2,736.56
2020	48,826	119,828	1,383,299	2,403.40

. Aqı	uaculture	_	S FISHERIES C	DATA		
	No.	Pro	duction (Tonnes))	Value (USD	
YEAR	Culturists	Freshwater	Brackishwater	Total	(000)	
2016	21,790	103,348	304,039	407,387	647,383	
2017	18,322	102,597	324,419	427,015	707,195	
2018	18,871	101,270	290,195	391,465	710,931	
2019	20,149	104,602	307,181	411,782	768,520	
2020	20,262	97,210	302,807	400,018	724,356	
Inla	nd Fisher	ries			1 USD = MYR 4.	
	YEAR	FISHERMAN	LANDING	VALUE (U	SD' MILLION)	
	2016	5,156	5,848	21.61		
	2017	5,107	5,177	21.70		
	2018	4,703	6,089	30.82		
	2019	3,205	5,569	21.77		
	2020	3,103	5,625	19.80		

ISSUES ON NATIONAL FISHERIES STATISTIC

- Wide area of coverage
 High no. of landing port to cover
- Insufficient enumerators
- Lack of supervisions
- · Lack of training
- Insufficient fund

NATIONAL STATISTIC ON FISH PROCESSING

- Incomplete data
- The data scattered in multi-agencies
- DOF only have the list of DOF-registered and smallscale fish processing companies
- Currently, they are approximately 250-300 smallscale fish processing companies in DOF database (this number does not represent Malaysia)
- Way forward; inter-agencies collaboration and compile all fish processing data available



NATIONAL STATISTIC ON FISH TRADE (EXPORT AND IMPORT)

YEAR	EXPORT (M.T)	VALUE (USD)	IMPORT (M.T)	VALUE (USD)
2015	259,763	635,394,351	444,346	876,697,030
2016	310,788	705,061,262	426,559	937,719,910
2017	248,899	734,337,287	431,857	1,009,800,708
2018	275,898	733,208,270	466,399	1,021,935,203
2019	316,291	878,348,072	473,866	1,127,587,941
				USD1=RM4.3

NATIONAL STATISTIC ON FISH TRADE (EXPORT AND IMPORT)


- Collected by custom, and delivered to relevant agencies on the first half of next year
- Published on national statistic (1-year delay)
- Multi-categories; import and export countries, commodities, quantity and value

COLLABORATION WITH INTERNATIONAL/ REGIONAL ORGANIZATION ON FISHERY STATISTICS

- I. FAO
 - I. provide data annually to FAO
 - II. Is it the same format with SEAFDEC?
- II. IOTC
 - I. provide data annually related to fish catch in Indian Ocean



COUNTRY PRESENTATION: MYANMAR




ASEAN-SEAFDEC Resolution and Plan of Action-2020/2030

- The Resolution and Plan of Action on Sustainable Fisheries for Food security for the in collaboration with the ASEAN and SEFADEC, and were adopted by the ASEAN Senior Officials and Ministries during the Special Senior Officials Meeting of the $41^{\rm st}$ Meeting of the ASEAN Ministers on Agriculture and Forestry on 5 August 2020 and the 42nd Meeting of the ASEAN Ministers on Agriculture and Forestry on 21 October 2020, as well as the Senior Official and Minister responsible for fisheries of Japan ad referendum.
- The Resolution and Plan of Action are envisaged to serve as policy framework and priority actions to support sustainable development of fisheries and enhancing the contribution of fisheries to food security and better livelihood of people in the region towards the coming decades.
- National Fishery policy framework consider to align with those above mentioned important document on statistics and information for implementing and improving national fisheries statistics and information system.
- Central Statistical Organization-CSO is government core agency for authorization for main and subsidiary law making for statistics. (pilot/research work for technical improvement done by Department arrangement and once to extend to national coverage, it is need to approve by CSO during the newly applied system

Country information on status and trend of fisheries and aquaculture (2015-2019 by quantity/value) Value- US \$ in Thousand Inland Capture Fishereis Marine Fisheries Aquaculture No. Year Value Qty Qty Qty 2015 999630 1463120 2267836 2854200 2485140 1645526 2016 1014420 1580670 2450038 2996740 5094458 1961865 1590360 2465058 3036410 5161897 2017 2018 1130350 1594970 2472203 3152140 5201031 150236 2019 1121350 1600053 2480080 3249700 53620 Variation depend on fish price and USS exchange time by time)

Issues on national fishery statistics systems and submission of statistics to SEAFDEC

- Still data collection manually and paper-based work from landing site and collection
- ed skilled enumerator under the department to cover all fisheries composition in
- different areas in the country both quantitative and qualitative Already to try to test the web-based data collection system only in Yangon region by
- 2016-2019, finding to improve both system and technical person for its expanding in the Need more training on basic statistics and technical improvement, e.g electronic based
- system/ less or remove data transition/ more realistic and reliable data for further necessary planning New DoF structure will properly support to the statistics system (currently 4 division
- extend to 8 division)
- Need successor plannig (change experienced people time by time)
- Q1-Fishery production/ Q3-Producer prices Q5-Water bodies /Q6-Fishing boat
- Q7-Fishing Unit/ Q9-Ornamental Production Q10-Seed Production



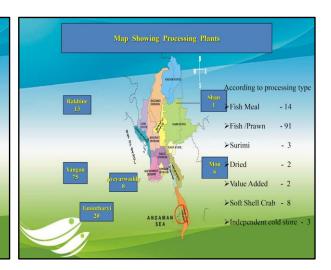




National Statistics on Fish Processing

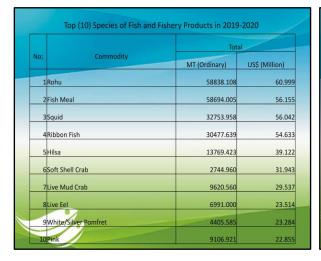
Currently there are 123 Processing Plants are registered of Department of Fisheries (DoF), Fishery establishments have been implementing to comply with International standards, Importing Countries requirement, encourage by Department of Fisheries. DoF directive 8/2018 is related with Technical Regulation on Export Import fishery products prepare by Trade Development program (Funded by EU) are enforced by Department of Fisheries, Quality Control and Research Section (QCRS – DoF).

Myanmar has been exporting fishery products as chill, frozen, dry and salted to over 40 countries such as China, Japan, Korea, Thailand, Malaysia, Middle East Countries and EU member countries, United State.












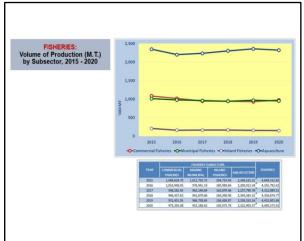




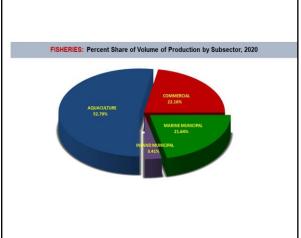
COUNTRY PRESENTATION: PHILIPPINES

























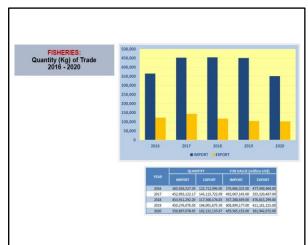


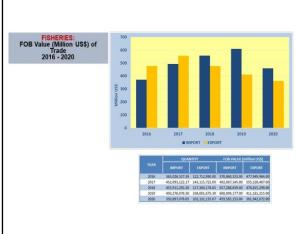









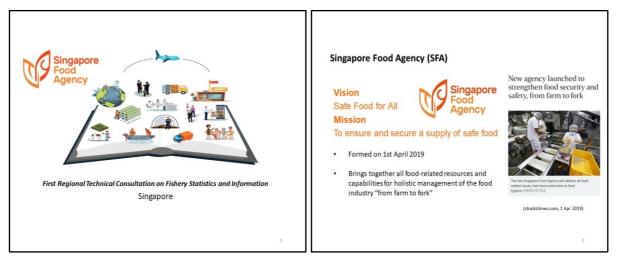




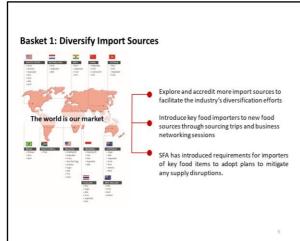


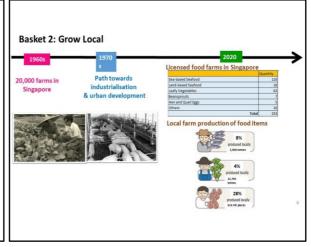


COUNTRY PRESENTATION: SINGAPORE











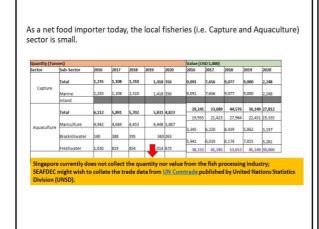
Basket 3: Grow Overseas



Overcome local constraints

- Limited land
- High capital costs and operating costs
- Open up new markets and forge stronger bilateral relationships
 - Foreign investments overseas
 - Increase food production in partnering country
 - Potential to re-export back to Singapore





Thank You

COUNTRY PRESENTATION: THAILAND

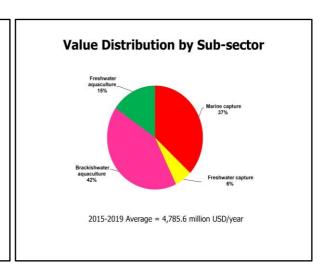
First Regional Technical Consultation on Fishery Statistics and Information in Southeast Asia

(21-22 September 2021, Online Meeting)

MS. Praewpan Kongprakhon, Statistician MS. Phakmanee Sengthin, Economist Department of Fisheries, Thailand

1. Fisheries and Aquaculture Quantity 2015 - 2019 Average: 2.43 million tons/year Quantity (1,600 Tons) 3,000 2,500 2,500 1

Quantity Distribution by Sub-sector (Average of 2015 - 2019) Freshwater aquaculture 17% Brackishwater aquaculture 21% Freshwater capture 55%



2. Issues and Constraints in National Data Collection System & Fishery Statistics Machanism

- 2.1 Budget & Staff inappropriate for work in case of sample surveys due to;
 - Work burden of monthly survey
 - A large sampling frame of freshwater surveys (Aquaculture & Capture)
- 2.2 Incomplete sampling frame especially for aquaculture surveys, could not enumerate all of non-registration farms.
- 2.3 Changing of culture accommodate to situation (trade incentive, fish price etc.) make difficulty for sampling and production estimation.
- 2.4 No statistical officer at provincial level, some data collectors insufficient knowledge affect data quality.
- 2.5. Poor cooperation from industrial sector



3. Current Submission

Form	Data	Year
Q1	Production by Sub-Sector	2019
Q2	Capture Production by Species - Freshwater - Marine	2019 2020
Q3	Producer Prices by Species	2020
Q4	Marine Capture Production by type of fishing gear & species	2020
Q5	Inland Production by Water Bodies	2019
Q6	Number of Fishing Boats (type & tonnage)	2020
Q7	Number of Fishing Units by Size of Boat	2020
Q8	Aquaculture of Fish, Crustacean and Molluscs by Species, Production, Environment and Fishing Area	2019
Q9	Aquaculture Production of Ornamental Fish	
Q10	Seed Production from Aquaculture	
Q11	Fishers	

4. Suggested Revision of the General Notes of the SEAFDEC Statistics Bulletin

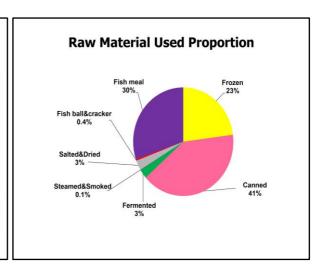
- Some definitions should be revised such as "small scale & large scale"

5. Marine Fish Processing

Raw material used by products Unit: Ton 2015 2,649,244 693,957 929,832 83,306 80,071 12,326 845,609 4,143 2016 2,242,266 516,010 861,907 80,997 11,161 696,857 71.054 4.280 2017 1,989,094 380,972 847,396 885 61,363 9,582 632,544 2018 1,934,452 402,467 893,422 559 7,716 546,681 39.028 44.579 2019 2,055,183 500,112 876,731 50,095 514 52,855 8,224 566,652 Avg. 2,174,049 498,704 881,858 63,973 9,802 657,669 59,967 2,076

 Unit: 1,000 USD

 2019
 2,274
 811
 1,231
 38
 1
 68
 8
 118



Data on Fish Processing

Data source : DOFCoverage : Marine fish

- Annual survey, published 1 year later

- Data category

- Quantity & Value of raw material used by type of products

- Number of plants by type of products

* Additional, Ice data (no. of plant / quantity & Value)

6. National Statistics on Fish Trade Export & Import 2016 - 2020 Ton Million Baht 2.500.000 250,000 150,000 1.500,000 50,000 500.000 IMPORT (Tons) 1.895.436.83 1.939.169.75 2.145,985.18 2.140.415.09 2.226,979.35 -IMPORT (M Baht) 113.892.75 126.104.65 132,964.39 124.381.14 120.127.20 197,583.18 213,036.60

Data on Fish Trade

- Data source : The Customs Department
- Monthly data, published 2 months later.
- Data category
 - Import & Export by commodities group
 - Shrim
- Cephalopods
- Fish
- Canned products
- Other fisheries products
- Import & Export by country



7. Collaboration between Thailand and International/Regional Organization on Fishery Statistics

- DOF by Fishery Statistics Group has reported national statistics to SEAFDEC, FAO, OECD and IOTC
- There are combine the forms together for same data such as SEAFDEC&FAO, FAO&OECD
- Some problems on completion
 - data not conform with classification, definitions or scope of data are defined => metadata and noted are important be included in reporting
 - some data not available/incomplete such as fishers

Thank you for your kind attention

COUNTRY PRESENTATION: VIET NAM

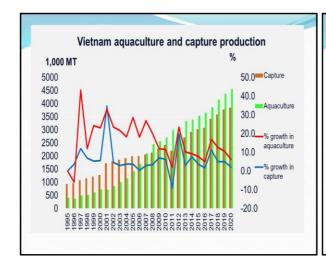
Vietnam fisheries and aquaculture

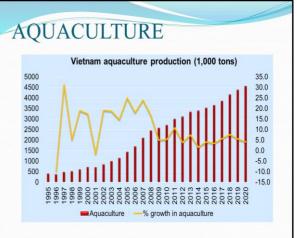
Presentation for SEAFDEC 2021

1. STATUS AND TREND OF FISHERIES

1.1. OVERVIEW

- Land area: 329,560 sq km; Coast line: 3,260 km; EEZ area: 1 million sq. km
- - Total production: 8.4 million MT (Catching: 3.85 million MT; Aquaculture: 4.56 million MT, include black tiger shrimp 267.700 tons, Vannamei 632.300, Pangasius is 1,560,000 tons).
 - Export: US\$8.4 billion;
 - Labour force: more than 4 millions (300,000 workers at the processing and seafood export: 179,601 workers at sea).
 - Fishing ships: total 94,572, including 2,662 boats > 24m long; 27,575 ones 15-24m long, 18,425 of 12-15m long, 45,950 of 6-12m long; 4,227 fishing teams with 29,588 fishing boats





ILISSUE ON STATISTICS SYSTEM AND SUBMISSION OF STATISTICS TO SEAFDEC

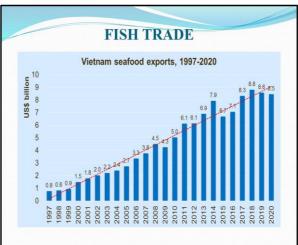
- Legal basic
- The Law on Statistics, 2003 (Law on Statistics No. 4/2003/QH11).
- The National Statistical Indicator System (Decision 43/2010/QD-TTg dated June 2nd,
- Fisheries Law, 2017: (Law on Fisheries No. 18/2017/QH14).
- The system of indicators for agriculture and rural development (Circular 16/2020/TT-BNNPTNT and Circular 17/2020TT-BNNPTNT)
- Organizations:
 - · GSO:
 - · Harvesting area, production, boats (with >90 CV)...(annually) by survey
 - Price of selected spicies (monthly) by survey
 - · Value of Fishery industry (quarterly)
 - MARD (D-FISH): monthly statistics on planting area, harvesting area of shrim, pangasius; monthly statistics on production on shrim, pangasius, tuna (Big eye, yellow fin), fishing boats... through administrative reports.
- * The two organizations have monthly, quarterly, annually meeting on data exchange
- Data collection and submition to SEAFDEC

ILISSUE ON STATISTICS SYSTEM AND SUBMISSION OF STATISTICS TO SEAFDEC

- Legal basic
- Organizations
- Data collection and submission to SEAFDEC problems:
 - Insufficient data (price, data on value, production of marine capture species by types of gears):
 - Differences on classification (production of aquaculture = Marine aquaculture + Inland aquaculture (No Brackishwater
 - + Freshwater)







- Peak in 2018 with 8,8 million USD, then declined slightly.
- Constrains:
 - · Yellow card from EU
 - The Covid-19 pandemic
 - · Strick food safety inspection in China
- Advantages:
- Free trade agreements (CPTPP, EVAAFTA,)

COLLABORATION ON FISHERY DATA

- Southeast Asian Fisheries Development Center (SEAFDEC): annual statistical data on fishery spicies production
- Western and Central Pacific Fisheries Commission (WCPFC): annual statistical data on tuna production

THANK YOU FOR YOUR LISTENING!

NEW AND UPDATED GLOBAL FRAMEWORKS RELATED TO FISHERY STATISTICS



WP04 NEW AND UPDATED GLOBAL FRAMEWORKS RELATED TO FISHERY STATISTICS

Stefania Vannuccini
Senior Fishery Officer (Statistics)
Leader - Statistics Team –
CWP Secretary
Fisheries and Aquaculture Division
Food and Agriculture Organization of the United Nations (FAO)
Rome, Italy
Stefania.Vannuccini@fao.org



CONTENTS

SUMMARY	
THE ROLE OF STATISTICS	
FAO AND CWP	
CWP HANDBOOK OF FISHERY STATISTICAL STANDARDS	
REVISION OF ISSCAAP	
ASFIS, ISSCAAP and role of FAO and CWP	
The rational for the revision	
CWP involvement	
Preliminary findings and proposal: criteria followed	
The proposal in detail	
PRELIMINARY CATEGORIZATION OF AQUACULTURE FARMING METHODS	
INTERNATIONAL STANDARD STATISTICAL CLASSIFICATION OF FISHERY VESSELS (ISSCFV) BY VESSEL	
Table 1: ISSCFV 2005 endorsed in 2019	
Table 2. Comparison of ISSCFV 1984 and ISSCFV 2005	
Intersessional Work of CWP	
SUSTAINABLE DEVELOPMENT GOALS (SDGs)	
FAO's action as custodian of SDG indicator 14.4.1	

SUMMARY

This document provides an overview of the critical role that accurate, timely and comparable statistics play in better monitoring the trends and the progress towards national and international development goals and targets. To enhance information on standards and harmonization capacities is essential and in this respect the major function played by the Coordinating Working Party on Fisheries Statistics will be illustrated. New and forthcoming issues and standards relevant to the fishery and aquaculture sector will also be shown. In addition, a brief overview of the Sustainable Development Goals is provided.

THE ROLE OF STATISTICS

Fisheries and aquaculture represent an important source of food, nutrition, income and livelihoods for hundreds of millions of people around the world. This is particularly relevant in Southeast Asia, where fish and fishery products represent the main source of animal protein for most of the population in the region and an important source of income and sustenance.

However, the marine and inland ecosystems and the resources they provide are increasingly threatened by changes in land-use, overfishing, illegal unreported unregulated (IUU) fishing, climate change, bycatches and discards, environment degradation and habitat destruction, poor management and many other factors. These issues can threaten the future expansion of the sector and affect its potentiality to continue to contribute significantly to food security and adequate nutrition.

For example, based on FAO's analysis of assessed commercial fish stocks ¹, despite notable progress in some areas, the share of fish stocks within biologically sustainable levels decreased from 90 percent in 1974, to 65.8 percent in 2017. Thus, 34.2 percent of fish stocks were estimated as fished at a biologically unsustainable level and therefore overfished. Global estimates indicate that IUU fishing counts between 11 million and 26 million tonnes each year, with an overall value between USD10–23 billion². Combatting IUU fishing is now firmly on the agenda of leading political initiatives. The United Nations (UN) Sustainable Development Goal (SDG) 14.4, which specifically calls for an end to IUU fishing, together with implementing science-based management plans and effectively regulating harvesting, represents an essential component to restore fish stocks.

Further benefits and the sustainability of fisheries can only be achieved through more cautious and effective fisheries and aquaculture management, with main emphasis in maintaining fully exploited fishery resources and recovering those that are overexploited or depleted. Knowledge of the status and trends of the sector, not limited to production, but encompassing the entire value chain, is key to both sound policy-making and to assess and track the performance of responsible fisheries management. The limited availability of information often constrains policy-making and planning. With information on fish stocks, governance and access to marine resources and markets, countries can gain a fuller picture of activities in their waters and design sound targeting policies to manage the sector. To better monitor the trends of the fishery and aquaculture sector, it is important that statistics are as precise, timely and detailed as possible.

¹ FAO. 2020. The State of World Fisheries and Aquaculture 2020. Sustainability in action. Rome. (also available at http://www.fao.org/3/ca9229en/CA9229EN.pdf)

² Agnew D.J., J. Pearce, G. Pramod, T. Peatman, R. Watson., J.R. Beddington (2009), "Estimating the worldwide extent of illegal fishing", *PLoS ONE*, Vol. 4(2).



Information often exists but is very fragmented, inaccessible (if not lost) or collected according to different standards. In many cases, the information is collected in isolation and without possibilities for linkages. This constitutes a major challenge to the implementation of cross-sectoral management. There is a need for integration among different data collection initiatives, across different sectors, and throughout the entire value chain, in particular for social and economic valuation in relation to sustainability. Such integration also entails the exchange of expertise and related methods and tools, while catering for particular requirements of aquatic resources.

In a context where information resources, expertise and tools are scattered among multiple organizations, mechanisms enabling efficient information networking are vital. In this respect, the following three components are deemed essential:

- 1. Enhance information standards and harmonization capacities to facilitate information exchange by enabling the use of common classifications, concepts and data structures;
- Provide global, regional and national data and information sharing platforms. Existing technologies can manage and analyse huge amounts of data collected through a diversity of methods and sensors;
- 3. Enhance partnerships and other networking arrangements. This is vital as no single organization in isolation can cover all the requirements.³

FAO AND CWP

FAO is the only source of global fisheries and aquaculture statistics, which represent a unique global asset for sector analysis and monitoring. The FAO Statistics Team of the Fisheries and Aquaculture Division NFISS) is responsible for the collection, compilation, validation, analysis and dissemination of these statistics, which are structured within different data collections (capture and aquaculture production, fisheries commodities production and trade, fishers and fish farmers, fishing vessels and apparent fish consumption).

NFISS' vision is to ensure that policy making and management decisions in fisheries and aquaculture at global, regional and national levels are based on the best available scientific evidence, information and data.

NFISS' mission is to provide access to global statistics, cross-disciplinary knowledge and analysis on the fishery and aquaculture sector and to enhance the capacity of member states through the provision of standards, guidelines, tools, expertise and training on fishery and aquaculture statistics and information systems.

The structure of the classifications used by NFISS to collate fisheries and aquaculture statistics has been agreed within the Coordinating Working Party on Fisheries Statistics (CWP)⁴, of which FAO NFISS serves as Secretariat. Functional since 1960, under Article VI-2 of Basic Text of FAO, CWP provides a mechanism for the coordination of fishery statistical programs of regional fishery bodies and other

³ For more information, see section on "Data needs for blue growth", in FAO. 2016.

⁴ http://www.fao.org/fishery/cwp/en

inter-governmental organizations whose remit relates to fishery statistics. The CWP's main purposes are:

- Continually review fishery statistics requirements for research, policy-making and management;
- Agree on standard concepts, definitions, classifications and methodologies for the collection and collation of fishery statistics;
- Make proposals for the coordination and streamlining of statistical activities among relevant intergovernmental organizations.

Since 1960, and with particular emphasis in the last few years, CWP has been active in developing or adapting existing standards to the fishery and aquaculture sector, thus contributing to connecting scattered and multidisciplinary sources of statistics and data.

The CWP is composed of experts nominated by intergovernmental organizations which have a competence in fishery and aquaculture statistics. There are currently 19 participating organizations in the CWP, including SEAFDEC.

During the last few years, the CWP met every three years with intersessional meeting/s held between the main sessions. Although the initial focus was on fisheries, with the growing importance of aquaculture the Fishery Subject Group (CWP-FS) and the Aquaculture Subject Group (CWP-AS) were established during the twenty-third session of the CWP in 2010, in accordance with the CWP Rules of Procedure. These groups were created to enhance the effectiveness of the CWP to address issues specific to capture fisheries and to aquaculture.

The latest session of CWP (twenty-sixth Session: CWP26) was held in Rome, Italy in May 2019⁵, while the Intersessional Aquaculture and Fisheries Subject Group Meetings of CWP (CWP-IS) met in Copenhagen, Denmark between the 19th and 22nd June 2017. The 5th and 6th meetings of CWP-AS and the 26th and 27th meetings of the CWP-FS were held during the last intersessional meeting and prior to the Session in May 2019.

Selected recent and forthcoming issues and standards discussed within CWP are analysed in the following sections of the document.

⁵ The documents discussed at CWP 26 and the report are available at http://www.fao.org/fishery/nems/41102/en



CWP HANDBOOK OF FISHERY STATISTICAL STANDARDS

Since the source and reference documents related to the concepts and definitions used in fishery statistics were widely dispersed and not always readily available, in 1982 CWP proposed that a "Handbook of fishery statistics" be put together. Subsequently renamed as the "CWP Handbook of fishery statistical standards", it covers a wide range of fishery statistical concepts, definitions, classifications and related matters as applied to fishery statistics by the international agencies. The main users are the CWP Member Agencies, national fisheries statistics offices, national administrations and other fishery agencies.

National systems might differ from those used internationally as they might have been developed for specific national purposes. However, it is important that national fisheries statistics programmes are coherent and consistent with common regional or inter-regional sets of statistical standards, and apply internationally recognized definitions, classifications and codes. The CWP Handbook of Fisheries Statistics Standards was created to serve as the basis for this integration and it is intended to assist in the development of national standards as logical extensions of the international standards. In its efforts to develop useful and practical systems, the CWP is consistently keeping these standards under review and welcomes the comments of the national authorities on the application of these international standards at the national level.

The current version of the Handbook is available at http://www.fao.org/fishery/cwp/search/en. It is largely based on the 1990 edition, but upgraded to a new IT framework with enhanced capacity of dynamic searching and an improved interface. Work is still being carried out to further expand its content.

The Handbook is a web-based document with continuous and timely updates, and with internal and external links to relevant information, including FAO Technical Reports. For those issues beyond the CWP's expertise, the Handbook will follow UN or other authoritative sources for concepts and will introduce such issues in a way suitable to the fishery and aquaculture framework. The Handbook will continue to not only provide the single authorized standards and concepts, but also to show a range of them where no agreed standards exist. All updates to the Handbook will need to be approved by CWP.

The handbook contains six main components:

- General introduction including a presentation of the capture fisheries and aquaculture chapters
- General concepts applicable to all relevant statistics (mainly following FAO policy)
- Capture fisheries specific concepts
- Aquaculture specific concepts
- Socio-economic section
- · Tools and resources

Work is also in progress to develop the CWP Catalogue, with classifications and Metadata Standards, which will include those endorsed or adopted by CWP as standards for fisheries statistics. It also illustrates a range of additional methodologies and practices in use by the CWP members in the case no standards exist.

The glossary represents a comprehensive set of definitions of the main data items presented in the Handbook. It also contains definitions of key terminology, concepts and commonly used acronyms.

References and additional bibliography contain the list of references and bibliography cited or suggested in each section of the Handbook.



REVISION OF ISSCAAP

ASFIS, ISSCAAP and role of FAO and CWP

One international adopted classification used to collect capture and aquaculture production statistics, regularly utilized by FAO, is the *List of Species for Fishery Statistics Purposes (ASFIS)*⁶ that includes 13 060 species items in the 2021 version, selected according to their interest or relation to fisheries and aquaculture. Since 2000, the ASFIS list has been made available on the Internet to provide external users with a standardized codification system covering most of the species items related to fishery activities. The list is a part of the ASFIS Reference Series which includes the authority lists, rules and guidelines for Aquatic Sciences and Fisheries Abstracts (ASFA)⁷. For each species item stored in a record, the following descriptors⁸ are available:

3-alpha code

- This is a code developed by the CWP for tabulations, questionnaires and publications in which the lack of space may impede the use of adequate descriptors in all the languages required;
- The 3-alpha identifier is a unique code made of three letters that is widely used for the exchange of data with national correspondents and among fishery agencies:
- It is assigned to a species item permanently (it is, thus, a permanent reference to that species item);
- The 3-alpha code is issued only for species of commercial significance;
- The three letters of the 3-alpha code are only sometimes related to the scientific or English name of the species items. In all other cases, the 3 letters are randomly assigned;
- FAO is the depository agency for the 3-alpha codes: requests for information and for the allocation of a 3-alpha code to new species should be addressed to FAO.

ISSCAAP code ⁹

- ISSCAAP stands for International Standard Statistical Classification for Aquatic Animals and Plants;
- ISSCAAP classifies aquatic commercial species into 50 groups and nine divisions on the basis of their taxonomic, ecological and economic characteristics;
- Currently, all species in the ASFIS List are classified by ISSCAAP group, with the exception of marine birds and snakes.

Taxonomic code

- The taxonomic code consists of five levels of aggregation (Main groupings, Orders, Families. Genera and Species):
- Taxonomic information (scientific name, author(s), family, and higher taxonomic classification);
- The taxonomic code is used by FAO for a more detailed classification of the species items and for sorting them out within each ISSCAAP group.

FAO is the depository agency for the classification and updating of ASFIS, but revision of ISSCAAP is done within the framework of CWP. The version currently in use of ISSCAAP is dated 2001, when a revision of the names and composition of the groups 33, 34 and 37 was implemented following a

⁶ http://www.fao.org/fishery/collection/asfis/en

⁷ http://www.fao.org/fishery/asfa/en

⁸ http://www.fao.org/fishery/static/ASFIS/ASFIS Structure.pdf

http://www.fao.org/fishery/static/Yearbook/YB2014 CD Master/root/capture/isscaap.pdf

recommendation of the CWP19¹⁰. The CWP 26 approved a revision of ISSCAAP that needs to be further refined for its final endorsement.

The rational for the revision

The ISSCAAP classification is widely used for fisheries and aquaculture statistical dissemination and analysis. Through it, aquatic species can be aggregated in a standard format, allowing a better and more coherent utilization of data for monitoring, management and planning purposes. For example, the ISSCAAP classification is used by FAO in disseminating its fisheries and aquaculture data in FishstatJ, online query panel tools, and the Yearbook of Fisheries and Aquaculture and the Status of Fisheries and Aquaculture (SOFIA) publication.

The current number of groups under each division varies between three and nine. For data analysis purposes, a higher number of groups under a division is generally desirable to better illustrate the details of the species composition. The present structure does not accurately reflect the growing importance of aquaculture as it does not allow a detailed monitoring of the sector specific trends. Since the 2000 revision of the ISSCAAP classification, aquaculture production has significantly expanded, while capture fisheries have remained relatively stable. The dominance of freshwater species in aquaculture production (about two/thirds of the production) implies the need to add more groups and to revise some of the present ones. These changes would certainly improve the details and clarity of specific types of farmed species groups for data extraction and analysis.

Finfish, crustaceans and molluscs are the most important species for both capture and aquaculture production. However, the number of groups assigned to freshwater species and marine species under the corresponding divisions 1 and 3 for these species are greatly imbalanced. At present, excluding diadromous species, a total of only five groups is assigned to freshwater species vs 22 groups for marine specie under ISSCAAP divisions 1, 3, 4 and 5.

CWP involvement

Taking into account the need to have a better representativeness of aquaculture species in the ISSCAAP classification, the CWP-AS started to discuss this issue in the intersessional period between CWP sessions 24 and 25 and reported its findings at CWP25 in February 2016. CWP-AS recognized that the existing ISSCAAP groupings were not necessarily effective in addressing the need to describe aquaculture production. It also noted that the national and international statistical institutes often created ad-hoc arbitrary species groupings according to their own needs. On the other hand, it also recognized the benefits of establishing well-balanced species groupings with appropriate hierarchies for enhancing harmonization and comparability of global statistics, in particular to support the cases where species-level identification of statistics would cause pragmatic difficulties. Since the issue had relevance for both aquaculture and capture fisheries statistics, the CWP-AS proposed to establish a Task Group for reviewing and developing a proposed revision of the ISSCAAP groupings to be presented at the next Session of CWP in 2019.

endorsed by the CWP (page 23 of the CWP Report (http://www.fao.org/3/a-y2606e.pdf)

¹⁰ In the revision, the species items of the former group 33 "Redfishes, basses, congers" were classified as coastal or demersal fishes and accordingly assigned to the new groups 33 "Miscellaneous coastal fishes" and 34 "Miscellaneous demersal fishes". The species formerly included in group 34 "Jacks, mullets, sauries" were moved to group 37, which was renamed "Miscellaneous pelagic fishes". For further information see FAO report on ISSCAAP groups (pages 42-49 at http://www.fao.org/fi/static-media/MeetingDocuments/cwp/cwp_19/CWP-19-FAO.pdf) presented at CW19 and the ISSCAAP's revision



This proposal was accepted by CWP25, with the indication that the proposal for revision should address the following objectives:

- establishing well-balanced species groupings with appropriate hierarchies for enhancing global harmonization and comparability of statistics;
- securing adequate level of segregation of freshwater farmed species;
- mitigating confidentiality, without losing comparability among data collected;
- the proposal will have to take into account a proper balance between CWP-AS and CWP-FS groups.

Preliminary findings and proposal: criteria followed

During the CWP intersessional meeting held in June 2017, the preliminary findings of the analysis undertaken on the ISSCAAP classification were presented, together with a first draft of a potential new structure. The preliminary findings highlighted that some important species and species groups need to be separately reported and that the label of some of the current groups should be modified in order to improve the clarity of the classification and avoid any potential confusion. The proposal included the creation of new ISSCAAP Groups under six divisions, and the revision of the names of several currently existing groups.

The criteria used for the proposed revision was the same utilized for the creation of the current ISSCAAP version, which include, among others, the taxonomic classification of aquatic species, the type of water as natural habitat of the species according to the salinity (freshwater vs marine water) and the behaviour and economic importance of the species. In addition, this proposal also took into consideration the feeding habit of the aquatic animal species, which is of vital importance in aquaculture.

In examining the proposal at the intersessional meeting in June 2017, CWP-AS supported the proposal, but recommended to hold further technical consultation with experts and data users with regard to the revisions, and to also submit the proposal to the CWP-FS group. It was decided that FAO would take the lead on this discussion and invite other CWP Members, including SEAFDEC, for an active participation and involvement in the revision process.

At the meetings of the Aquaculture Subject Group in May 2019 a revised proposal was submitted that then was approved by CWP26. Yet, some issues in terms of names and coding were still present and CWP indicated that

The proposal in detail

In examining the proposed amendments in detail, it is important to highlight that the proposal is still in a preliminary phase and more work and consultation is needed to further improve it. In addition the reported new numbering should not be taken into account at this stage as it is arbitrary. The proposed additions/revisions are highlighted in grey. More detailed information can be found at http://www.fao.org/fi/static-media/MeetingDocuments/cwp/cwp_26/2e.pdf and the one approved by CWP at Appendix 6 at http://www.fao.org/3/ca6684en.pdf

Division 1: Freshwater fishes

Current	Potential revision
1 Freshwater fishes	1 Freshwater fishes
11 Carps, barbels and other cyprinids	Carps, barbels, river suckers
12 Tilapias and other cichlids	Loaches and hillstream loaches
13 Miscellaneous freshwater fishes	Tilapias and other cichlids
	Freshwater catfishes
	Freshwater perches and basses
	Snakeheads
	Characins
	Swamp eels and spiny eels
	Miscellaneous freshwater fishes

Division 2: Diadromous species

Current	Potential revision
2 Diadromous fishes	2 Diadromous and euryhaline fishes
21 Sturgeons, paddlefishes	Sturgeons, paddlefishes
22 River eels	Anguilla eels
23 Salmons, trouts, smelts	Salmons, trouts, smelts
24 Shads	Shads
25 Miscellaneous diadromous fishes	Milkfish, mullets
	Euryhaline puffer fishes
	Miscellaneous diadromous and euryhaline fishes

Note:

A number of euryhaline finfish species, including milkfish, mullets, barramundi and Japanese seabass, are globally important species for aquaculture in terms of volume. Their separation into different ISSCAAP Groups is based on their feeding habits.



For the re-assignment of species into the proposed group 26, species such like Milkfish need to be removed from "Group 25 Miscellaneous diadromous fishes" and mullets from "Miscellaneous coastal fishes".

For the re-assignment of species Barramundi need to be removed from "Group 25 Miscellaneous diadromous fishes" and Japanese seabass from "Miscellaneous coastal fishes".

Division 3: Marine fishes

Current	Potential revision
3 Marine fishes	3 Marine fishes
31 Flounders, halibuts, soles	31 Flounders, halibuts, soles and other flatfishes
32 Cods, hakes, haddocks	nathanes
33 Miscellaneous coastal fishes	32 Cods, hakes, haddocks
34 Miscellaneous demersal fishes	33 Miscellaneous coastal fishes
35 Herrings, sardines, anchovies	34 Miscellaneous demersal fishes
36 Tunas, bonitos, billfishes	35 Herrings, sardines, anchovies
37 Miscellaneous pelagic fishes	36 Tunas, bonitos, billfishes
38 Sharks, rays, chimaeras	37 Miscellaneous pelagic fishes
39 Marine fishes not identified	38 Sharks, rays, chimaeras
	39 Marine fishes not identified

Division 4: Crustaceans

Current	Potential revision
4 Crustaceans	4 Crustaceans
41 Freshwater crustaceans	Freshwater shrimps and prawns
42 Crabs, sea-spiders	Freshwater crayfishes
43 Lobsters, spiny-rock lobsters	Miscellaneous freshwater crustaceans
44 King crabs, squat-lobsters	Marine crabs, sea-spiders
45 Shrimps, prawns	Lobsters, spiny-rock lobsters
46 Krill, planktonic crustaceans	King crabs, squat-lobsters
47 Miscellaneous marine crustaceans	Marine shrimps and prawns
	Krill, marine planktonic crustaceans
	Miscellaneous marine crustaceans

Division 5: Molluscs

Current	Potential revision
5 Molluscs	5 Molluscs
51 Freshwater molluscs	51 Freshwater molluscs
52 Abalones, winkles, conchs	52 Abalones, winkles, conchs and other sea
53 Oysters	snails
54 Mussels	53 Oysters
55 Scallops, pectens	54 Sea Mussels
56 Clams, cockles, arkshells	55 Scallops, pectens
57 Squids, cuttlefishes, octopuses	56 Clams, cockles, arkshells and other bivalves
58 Miscellaneous marine molluscs	57 Squids, cuttlefishes, octopuses
	58 Miscellaneous marine molluscs

Division 6: Whales, seals and other aquatic mammals

Current	Potential revision



6 Whales, seals and other aquatic mammals	6 Whales, seals and other aquatic mammals
61 Blue-whales, fin-whales	61 Blue-whales, fin-whales
62 Sperm-whales, pilot-whales	62 Sperm-whales, pilot-whales
63 Eared seals, hair seals, walruses	63 Eared seals, hair seals, walruses
64 Miscellaneous aquatic mammals	64 Miscellaneous aquatic mammals

Division 7: Miscellaneous aquatic animals

Current	Potential revision
7 Miscellaneous aquatic animals	7 Miscellaneous aquatic animals
71 Frogs and other amphibians	71 Frogs, salamanders and other amphibians
72 Turtles	72 Turtles
73 Crocodiles and alligators	73 Crocodiles, alligators and caimans
74 Sea-squirts and other tunicates	74 Sea-squirts and other tunicates
75 Horseshoe crabs and other arachnoids	75 Horseshoe crabs and other arachnoids
76 Sea-urchins and other echinoderms	76 Sea-urchins and other echinoderms
77 Miscellaneous aquatic invertebrates	Sea cucumbers
	Marine worms
	Miscellaneous aquatic invertebrates

Division 8: Miscellaneous aquatic animal products

Current	Potential revision
8 Miscellaneous aquatic animal products	8 Miscellaneous aquatic animal products
81 Pearls, mother-of-pearl, shells	81 Pearls, mother-of-pearl, shells
82 Corals	82 Corals
83 Sponges	83 Sponges

Division 9: Aquatic plants

Current	Potential revision
9 Aquatic plants	9 Aquatic plants
91 Brown seaweeds	Brown algae
92 Red seaweeds	Red algae
93 Green seaweeds	Marine macro green algae
94 Miscellaneous aquatic plants	Aquatic Cyanobacteria (blue-green algae)
	Miscellaneous aquatic micro-algae
	Miscellaneous aquatic macrophytes
	Miscellaneous aquatic plants



PRELIMINARY CATEGORIZATION OF AQUACULTURE FARMING METHODS

At CWP 26, a preliminary structured list of aquaculture farming systems (culture methods) was presented as baseline information and reference to update the international aquaculture farming systems classification in use since the 1980s. The list is structured with hierarchy levels under 12 categories based on a set of criteria and consideration

- 1. Earthen ponds
- 2. Tanks and raceways
- 3. Man-made and semi man-made water bodies
- 4. Lakes, lagoons and other natural water bodies
- 5. Cages
- 6. Pens and enclosures
- 7. RAS (recirculating aquaculture systems)
- 8. Rice-Fish culture and integration with other aquatic crop plantation
- 9. Culture methods for shelled molluscs
- 10. Culture methods for seaweeds
- 11. Culture methods for microalgae
- 12. Other culture methods

Adjusted exhaustive list of aquaculture farming methods

1 Earthen ponds

excavated or constructed earthen ponds (usually of regular shape)
modified or renovated natural ponds (often less regular in shape and larger in size)

earthen ponds without lining
earthen ponds with lining
lined with synthetic material
lined with cement and other materials

rain-fed undrainable earthen ponds
irrigated and drainable earthen ponds
irrigated with surface water
irrigated with underground water
irrigated with brackish or sea water
irrigated with underground sea water

earthen pond monoculture earthen pond polyculture in-pond mixed polyculture

partitioned pond polyculture

pond polyculture with species partitioned by net or fence

pond polyculture with species partitioned with cages or happas

pond polyculture with species partitioned with baskets or boxes on floating

racks

earthen pond culture without in-pond integration earthen pond culture with in-pond integration

in-pond integration with aquatic vegetable planted on pond bottom in-pond integration with floating aquatic plants in-pond integration with plant crops on floating beds

earthen ponds without aeration

earthen ponds with aeration

aerated with floating aerator, paddle wheel or air-jet aerated with on-bottom nano-hose aeration

earthen pond culture without effluent treatment for discharge earthen pond culture with effluent treatment for discharge

effluent treated on farm with manufactured facilities and equipment
effluent treated with uses of extra ponds for sedimentation and bio-treatment
effluent treated with on-farm uses of extra ponds for treatment
effluent treated with communal uses of extra ponds for treatment

earthen pond with in-pond raceway recirculating system

with in-pond raceway recirculating system built on bottom with in-pond raceway recirculating system floating above bottom earthen pond with out-of-pond tank recirculating system partitioned pond system & split-pond system

openly exposed earthen ponds greenhouse-covered earthen ponds

earthen ponds covered with greenhouse of permanent manufactured structure earthen ponds covered with greenhouse of temporary structures

earthen ponds with steep dykes

earthen ponds with exposed area for other related uses

Earthen ponds with area for sunbath or feeding of farmed animals (turtles, frogs, etc.)

Earthen ponds with area for green folder plantation for feeding farmed animals in ponds

earthen ponds irrigated without heating or cooling earthen ponds irrigated with heating or cooling

earthen ponds irrigated and heated

earthen ponds irrigated and heated with geothermal energy earthen ponds irrigated and heated with other energy (e.g. power plant waste hot water)

earthen ponds irrigated and cooled

earthen ponds irrigated and cooled with cold water from LNG regasification terminal earthen ponds irrigated and cooled with OTEC deep sea water

2 Tanks and raceways

raceways

raceways of permanent construction (cement and bricks, etc.) raceways constructed with removable structure and materials traditional stone walled flow-through tanks in mountainous regions



raceways openly exposed raceways under roof or covering raceways in greenhouse

raceways in greenhouse of permanent manufactured structure raceways in greenhouse of temporary structures

tanks

tanks of permanent construction (cement and bricks, etc.) tanks constructed with removable structure and materials tanks manufactured by industry

tanks openly exposed
tanks under roof or covering
tanks in greenhouse
tanks in greenhouse of permanent manufactured structure
tanks in greenhouse of temporary structures

* additional filter by type water used for raceways and tanks:

surface water, pumped or diverted underground water brackish or sea water underground sea water

3 Man-made and modified water bodies used for aquaculture

small reservoirs, dammed water bodies and barrages irrigation canals and ditches borrow pits and dugouts ex-mining pools impounded land depression areas (caused by mining, etc.) crop farm ponds and farm reservoirs small lagoons or salt marshes modified with water management facilities like water gates valliculture and jiwei (gei-wai), etc.

* additional filter by period of impoundment in the year of permanent impoundment of seasonal impoundment

4 Lakes and other natural water bodies used for aquaculture

lakes

oxbow lakes (locally called "boars" in Bangladesh and West Bengal, India) wetland (locally called "beel" or "beal" in Bangladesh and India) seasonal flood plains seasonal lakes (locally called seasonal tanks in Sri Lanka) potholes (in North America)

* additional filter by period of impoundment in the year if needed

of permanent impoundment of seasonal impoundment

5 Cages

traditional / conventional net cages stationary traditional / conventional net cages in shallow waters floating traditional / conventional net cages traditional wooden / bamboo cages

modern net cages

metal framed floating net cages (HDPE = high-density polyethylene)
metal mesh cages
perforated metal sheet cages
flexible framed floating net cages
HDPE framed floating net cages (HDPE = high-density polyethylene)
with on-the-spot monitoring, control and management platform
without off-the-spot land-based monitoring, control and management
modern net cages of synthetic netting materials
modern net cages of copper alloy wire net fitting

modern net cages installed in protected coastal area or inside fjords modern net cages installed in exposed offshore area modern net cages without fish waste collection devices for disposal/treatment on land modern net cages with fish waste collection devices for disposal/treatment on land

ultra-modern net cages (engineered/manufactured with latest tech and automation) floating (or semi-submersible) ultra-modern net cages fully submersible or bottom-sitting ultra-modern net cages

6 Pens and enclosures

traditional net pens supported with poles modern net pens with fortified supporting frame

enclosures without supporting poles or frame enclosures supported with poles or frame

7 Recirculation aquaculture systems (RAS) with manufactured equipment

RAS system with tailored design and manufactured facilities and equipment single storey large rearing tank installation multiple storey small-to-medium rearing tank installation stacked multi-storey boxes for individual rearing of aquatic animals (crab condominium) RAS system using modified recycled structures (out-of-use shipping containers, etc.)

aquaponics

commercial scale aquaponics system



small backyard scale aquaponics system

8 Rice-fish culture and other integrated farming systems with plant crop

rice-fish culture

rice-fish culture in conventional rice field (paddy)
rotational rice-fish culture
rice-fish co-culture
rice-fish culture in renovated rice field (paddy) to suit aquaculture
rotational culture
co-culture

rice-fish culture without artificial feeding rice-fish culture with artificial feeding

farming integrated with other aquatic plant crops integration with aquatic vegetables integration with aquatic herbs, flower, etc.

9 Culture of shelled molluscs (and benthic animals like sea cucumber & sea urchins)

on-bottom culture

sea ranching - seeds sowed at seabed inter-tidal mudflat - seeded sowing (shelled molluscs) (polyculture with other species in coastal earthen ponds is also commonly practiced) (culture of gastropod molluscs in tanks is also commonly practiced)

off-bottom culture

longline ropes (suspended vertically in column) with anchors and buoyance net bags on stationery racks installed in inter-tidal zone or in shallow sea baskets or trays on stationery racks installed in inter-tidal zone or in shallow sea rafts (with seeded ropes for culture attached) poles (of rock, cement, bamboos and other materials) lantern net cages suspended from floating longline or raft (mostly for scallops) perforated plastic boxes suspended from floating longline or raft abalone houses in floating net cages automated truss-structured abalone culture platform (modern high-tech)

10 Culture of marine macroalgae (seaweeds)

longline ropes (suspended horizontally or vertically in the sea) with anchors and buoyance web or net of ropes fixed on stationery racks or poles typically in inter-tidal areas rafts or floating racks (with seeded ropes for culture attached) floating baskets (chained with ropes; seaweeds protected from grazing animals) sleeve shaped long net bags (seaweed seedling held inside) suspended net trays (mostly for sea grapes) (tanks are used, too)

11 Culture of microalgae (including cyanobacteria, etc.)

plastic bags (transparent) closed biophotoreactors systems (tubes or flat panels) (raceways and tanks are more commonly used) (tanks also used)

12 Other culture methods



INTERNATIONAL STANDARD STATISTICAL CLASSIFICATION OF FISHERY VESSELS (ISSCFV) BY VESSEL

The International Standard Statistical Classification of Fishing Vessels (ISSCFV) by vessel types, based on the type of gear used by the vessels, was first approved at the 12th Session of the Coordinating Working Party on Fishery Statistics Copenhagen, Denmark, 25 July-1 August 1984. The classification was revised in 2005, further amended in 2007 and 2019 and finally endorsed at CWP 26 in 2019.

For the revised structure, careful emphasis was made that the ISSCFV categories should be based on consideration of vessel structural characteristics, while modernizing some categories to better reflect vessel types currently used in fisheries. The classification also moved to a two-level hierarchy and this allowed for the streamlining of the classification to be accomplished while the creation of a flexible third level that can be customized allows for specific vessel types to be accommodated, as needed. In this way local vessel type categories can be implemented by the countries to meet their needs while still freeing the classification from becoming too broad in order to cover all eventualities

The structure of the classification is provided below in Table 1, while Table 2 shows the comparison between the 2005 and the 1984 version is re

Table 1: ISSCFV 2005 endorsed in 2019

	ISSCFV 2005 (including 2007	amendment) revision	ISSCFV Code	Standard Abbreviation	
	Fishing Vessel Category	Fishing Vessel Category Sub- Category			
	Trawlers		1	то	
		Otter trawlers	1.1	OT	
		Pair trawlers	1.2	PT	
		Beam trawlers	1.3	BT	
		Side trawlers	1.4	TS	
		Stern trawlers	1.5	TT	
		Trawlers nei	1.9	TOX	
	Purse seiners		2	SP	
Fishing		Purse Seiners - American type	2.1	SPA	
Fishing vessels		Purse Seiners - European type	2.2	SPE	
		Drum seiners	2.3	SPD	
		Purse seiners nei	2.9	SPX	
	Seiners (other)		3	so	
		Seiners nei	3.9	SOX	
	Dredgers		4	DO	
		Dredgers nei	4.9	DOX	
	Lift netters		5	NO	
		Stick-held dip netters	5.1	NS	

ISSCFV 2005 (including 2007	amendment) revision	ISSCFV Code	Standard Abbreviat
Fishing Vessel Category	Fishing Vessel Category Sub- Category		
	Lift netters nei	5.9	NOX
Gillnetters		6	GO
	Drifters	6.1	GD
	Set netters	6.2	GS
	Gillnetters nei	6.9	GOX
Trap setters		7	wo
	Pot vessels	7.1	WP
	Trap setters nei	7.9	WOX
Longliners		8	LL
	Bottom	8.1	LB
	longliners Midwater		
	longliners	8.2	LM
	Longliners nei	8.9	LLX
Line vessels (other)		9	LO
	Jigger vessels	9.1	LJ
	Pole and Line	9.2	LP
	vessels		
	Trollers Hand liner	9.3	LT
	vessels	9.4	LH
	Line vessels nei	9.9	LOX
Multipurpose vessels		10	мо
	Purse		
	seine/pelagic trawlers	10.1	MTS
	Multipurpose		
	trawlers (in combination	10.2	MTW
	with longline, trap, gillnet,	10.2	IVI I W
	dredge)		
	Multipurpose non trawlers	graph that	V40740+034039
	(longline,	10.3	MLG
	gillnet, trap)		
	Multipurpose vessels nei	10.9	MOX
Recreational fishing vessels		18	RO
	Recreational		
	fishing vessels nei	18.9	ROX
Other fishing vessels		19	FX



	ISSCFV 2005 (including 2007 ame	endment) revision	ISSCFV Code	Standard Abbreviation
	Fishing Vessel Category	Fishing Vessel Category Sub- Category		
Vessels supporting fishing	Motherships	Motherships nei	20 20.9	HO HOX
related activities	Fish carriers and reefers		21	FO
activities		Refrigerated transport vessels	21.1	FR
		Fish carriers and reefers nei	21.9	FOX
	Support vessels		23	SA
		Bunkering tanker vessels	23.1	SB
		Towing vessels	23.2	ST
		Support and auxiliary ships nei	23.9	SAX
	Fishery research and survey vessels		25	RT
		Fishery research and survey vessels nei	25.9	RTX
	Patrol vessels		26	PX
		Patrol vessels nei	26.9	PXX
	Fishery training vessels		27	со
		Fishery training vessels	27.9	cox
	Vessels supporting fishing related activities		29	vo
		Multipurpose vessels supporting fishing related activities	29.1	VOM
		Vessels supporting fishing related activities, nei	29.9	VOX

Table 2. Comparison of ISSCFV 1984 and ISSCFV 2005

ISSCFV 1984		ISSCFV Code	Standard Abbreviation	ISSCFV 2005 (including 2007 amendment) revision		ISSCFV Code	Standard Abbreviation
Fishing Vessel Category	Fishing Vessel Sub-Category			Fishing Vessel Category	Fishing Vessel Sub-Category		
Trawlers		01.0.0	то	Trawlers		1	то
Trawlers	Side trawlers	01.1.0	TS	Trawlers	Side trawlers	1.4	TS
Trawlers	Side trawlers wet-fish	01.1.1	TSW	Trawlers	Trawler nei	1.9	TOX
Trawlers	Side trawlers freezer	01.1.2	TSF	Trawlers	Trawler nei	1.9	TOX
Trawlers	Stern trawlers	01.2.0	TT	Trawlers	Stern trawlers	1.5	TT
Trawlers	Stern trawlers wet-fish	01.2.1	TTW	Trawlers	Trawler nei	1.9	TOX
Trawlers	Stern trawlers freezer	01.2.2	TIF	Trawlers	Trawler nei	1.9	TOX
Trawlers	Stern trawlers factory	01.2.3	TTP	Trawlers	Trawler nei	1.9	TOX
Trawlers	Outrigger trawlers	01.3.0	TU	Trawlers	Otter trawlers	1.1	OT
				Trawlers	Pair trawlers	1.2	PT
				Trawlers	Beam trawlers	1.3	BT
				Trawlers	Trawler nei	1.9	TOX
Trawlers	Trawler nei	01.9.0	TOX	Trawlers	Trawler nei	1.9	TOX
Seiners		02.0.0	so	Seiners (other)		3	SO
Seiners	Purse seiners	02.1.0	SP	Purse seiners	Purse Seiners - American type	2.1	SPA
				Purse seiners	Purse Seiners - European type	2.2	SPE
				Purse seiners Purse seiners	Drum seiners Purse seiners nei	2.3	SPD SPX
Seiners	North American type	02.1.1	SPA	Purse seiners	Purse Seiners - American type	2.1	SPA
Seiners	European type	02.1.2	SPE	Purse seiners	Purse Seiners - European type	2.2	SPE
Seiners	Tuna purse seiners	02.1.3	SPT	Purse seiners	Purse Seiners - American type	2.1	SPA
				Purse seiners	Purse Seiners - European type	2.2	SPE
				Purse seiners	Purse seiners nei	2.9	SPX
Seiners	Seiner netters	02.2.0	SN	Purse seiners	Purse seiners nei	2.9	SPX
Seiners	Seiner nei	02.9.0	SOX	Purse seiners	Purse seiners nei	2.9	SPX
Duadana	-	02.0.0	DO	Seiners (other)	Seiners nei	3.9	SOX
Dredgers	using boat	03.0.0	DO	Dredgers		4	DO
Dredgers	dredge	03.1.0	DB	Dredgers	Dredgers nei	4.9	DOX
Dredgers	using mechanical dredge	03.2.0	DM	Dredgers	Dredgers nei	4.9	DOX
Dredgers	Dredgers nei	03.9.0	DOX	Dredgers	Dredgers nei	4.9	DOX
Lift netters	80 .00	04.0.0	NO	Lift netters		5	NO
Lift netters	using boat operated net	04.1.0	NB	Lift netters	Lift netters nei	5.9	NOX



ISSCFV 1984		ISSCFV Code	Standard Abbreviation	ISSCFV 2005 (including 2007 amendment) revision		ISSCFV Code	Standard Abbreviation
Fishing Vessel Category	Fishing Vessel Sub-Category			Fishing Vessel Category	Fishing Vessel Sub-Category		
Lift netters	Lift netters nei	04.9.0	BOX	Lift netters	Lift netters nei	5.9	NOX
Gillnetters		05.0.0	GO	Gillnetters		6	GO
				Gillnetters	Drifters	6.1	GD
				Gillnetters	Set netters	6.2	GS
				Gillnetters	Gillnetters nei	6.9	GOX
Trap setters	D-+1-			Trap setters		7	WO
	Pot vessels	06.1.0	WOP		Pot vessels	7.1	WP
	Trap setters nei	06.9.0	WOX		Trap setters nei	7.9	WOX
Liners		07.0.0	LO	Line vessels (other)		8	TO
Liners	Handliners	07.1.0	LH	Line vessels (other)	Line vessels nei	9.9	LOX
Liners	Longliners	07.2.0	LL	Longliners	Bottom longliners	8.1	LB
				Longliners	Midwater longliners	8.2	LM
				Longliners	Longliners nei	8.9	LLX
Liners	Tuna longliners	07.2.1	LLT	Longliners	Midwater longliners	8.2	LM
				Longliners	Longliners nei	8.9	LLX
Liners	Pole and line vessels	07.3.0	LP	Line vessels (other)	Line vessels nei	9.9	LOX
Liners	Japanese type	07.3.1	LPJ	Line vessels (other)	Line vessels nei	9.9	LOX
Liners	American type	07.3.2	LPA	Line vessels (other)	Line vessels nei	9.9	LOX
Liners	Trollers	07.4.0	LT	Line vessels (other)	Trollers	9.3	LT
Liners	Liners nei	07.9.0	LOX	Longliners	Bottom longliners	8.1	LB
				Longliners	Midwater longliners	8.2	LM
				Longliners Line vessels	Longliners nei Jigger vessels	8.9 9.1	LLX LJ
				(other) Line vessels (other)	Pole and Line vessels	9.2	LP
				Line vessels (other)	Trollers	9.3	LT
				Line vessels (other)	Hand liner vessels	9.4	LH
				Line vessels (other)	Line vessels nei	9.9	LOX
Vessels using pumps for fishing		08.0.0	PO	Multipurpose vessels		10	мо
Multipurpose vessels		09.0.0	МО	Multipurpose vessels		10	МО
Multipurpose vessels	Seiner- handliners	09.1.0	MSN	Multipurpose vessels	Multipurpose non trawlers (longline, gillnet, trap)	10.3	MLG

ISSCFV 1984		ISSCFV Code	Standard Abbreviation	ISSCFV 2005 (including 2007 amendment) revision		ISSCFV Code	Standard Abbreviation
Fishing Vessel Category	Fishing Vessel Sub-Category			Fishing Vessel Category	Fishing Vessel Sub-Category		
Multipurpose vessels	Trawler-purse seiners	09.2.0	MTS	Multipurpose vessels	Purse seine/pelagic trawlers	10.1	MTS
Multipurpose vessels	Trawler-drifters	09.3.0	MTG	Multipurpose vessels	Multipurpose trawlers (in combination with longline, trap, gillnet, dredge)	10.2	MTW
Multipurpose vessels	Multipurpose vessels nei	09.9.0	MOX	Multipurpose vessels	Multipurpose vessels nei	10.9	MOX
Recreational fishing vessels		10.0.0	RO	Recreational fishing vessels	Recreational fishing vessels nei	18 18.9	RO ROX
Fishing vessels not specified		49.0.0	FX	Other fishing vessels	Other fishing	19 19.9	FX FXX
M-0		11.0.0	HO	Madhambina	vessels nei	100000	CONTROL OF
Motherships Motherships	Salted-fish motherships	11.0.0	HO HSS	Motherships Motherships	Motherships nei	20.9	нох
Motherships	Factory motherships	11.2.0	HSF	Motherships	Motherships nei	20.9	HOX
Motherships	Tuna motherships	11.3.0	HST	Motherships	Motherships nei	20.9	нох
Motherships	Motherships for two-boat	11.4.0	HSP	Motherships	Motherships nei	20.9	HOX
Motherships	Purse seining Motherships nei	11.9.0	нох	Motherships	Motherships nei	20.9	HOX
Fish carriers		12.0.0	FO	Fish carriers and reefers	Refrigerated transport vessels Fisher carriers	21.1	FO FR
				Non-fishing	and reefers nei	21.9	FOX
Hospital ships		13.0.0	КО	vessels nei		29	VOX
Protection and survey vessels		14.0.0	ВО	Patrol vessels	Patrol vessels	26	PX
Fishery				Fishery	nei	26.9	PXX
research vessels		15.0.0	ZO	research and survey vessels	Fishery research and survey vessels nei	25 25.9	RTX
Fishery training vessels		16.0.0	со	Fishery training vessels		27	со
					Fishery training vessels	27.9	COX



ISSCFV 1984		ISSCFV Code	Standard Abbreviation	ISSCFV 2005 (including 2007 amendment) revision		ISSCFV Code	Standard Abbreviation
Fishing Vessel Category	Fishing Vessel Sub-Category			Fishing Vessel Category	Fishing Vessel Sub-Category		
Non-fishing vessels nei		99.0.0	VOX	Support vessels		23	SA
					Bunkering tanker vessels	23.1	SB
					Towing vessels	23.2	ST
					Support and auxiliary ships nei	23.9	SAX
Non-fishing vessels nei		99.0.0	vox	Vessels supporting fishing related activities		29	vo
					Multipurpose vessels supporting fishing related activities	29.1	VOM
					Vessels supporting fishing related activities, nei	29.9	vox

INTERSESSIONAL WORK OF CWP

CWP 26 in May 2019 agreed on the establishment of the following Task Groups (TG). The preliminary results of the TG will be presented at the CWP Intersessional in November 2021 and then at CWP 27 Session in 2022.

Ad-hoc TG on fishing concepts

- Fishing effort: potential standard (including consideration of STATLANT B)
- Fishing activity information section of the handbook

Ad-hoc TG on catch concepts

- To elaborate and review CWP Catch Concept Diagram Annex B1
- Retained catch, Bycatch, Intended catch
- Consider the broader context of recreational, small-scale, artisanal, commercial, semiindustrial and industrial fisheries

Ad-hoc TG on reference harmonization (TG-RH)

- CWP catalogue, Implementation guidelines
- CWP coding system for water jurisdiction areas, territorial Seas and inland waters
- Fishing activity (presented as logbook) data structure

Ad-hoc TG on the Aquaculture section of the CWP Handbook

• CWP revision of the Handbook

Ad-hoc TG to review best practices and to address confidentiality matters

- to analyxe different collection systems of the CWP members to reduce burden on countries and streamline collection
- to analyxe confidentiality rules of CWP members

•



SUSTAINABLE DEVELOPMENT GOALS (SDGs)





On 25 September 2015, Member States of the United Nations adopted the 2030 Agenda for Sustainable Development and the SDGs, a set of 17 aspirational objectives with 169 targets expected to guide actions of governments, international agencies, civil society and other institutions over the period 2016–2030. The SDGs represent the first global development push in history led by the Member States. They set out specific objectives for countries to be met within a given time frame, with achievements monitored periodically to measure progress and ensure that no one is left behind. To achieve the global transition to sustainable development, countries are now establishing an enabling environment of policies, institutions and governance – grounded in a sound evidence-based approach that takes into account the three dimensions of sustainability (economic, social and environmental) - with closely interwoven targets.

A significant factor in the success of the SDGs will be new and effective ways of collecting data, monitoring targets and measuring progress. The 2030 Agenda has set in place a global reporting structure that includes inputs at local, national and regional levels, and culminates in the UN High-Level Political Forum, an annual intergovernmental meeting that provides guidance and recommendations, identifies progress and challenges, and mobilises action to accelerate implementation of the 17 SDGs.

Indicators are the foundation of this mutual accountability structure. In March 2016, the UN Statistical Commission identified as a "practical starting point" 230 indicators to monitor the SDGs' 169 targets. These global indicators will help countries measure the progress they are making towards achieving objectives, learn from experiences and understand which areas to prioritise and allocate resources to. According to the principle of national ownership, countries are chiefly responsible for gathering data. The sheer weight of indicators, however, represents an immense challenge for countries. International agencies can lend assistance by strengthening national capacities and ensuring that data are comparable and aggregated at sub-regional, regional and global levels. FAO is recognized as having a fundamental global role in developing methods and standards for food and agriculture statistics, and in providing technical assistance that can help countries meet the new monitoring challenges. FAO is

proposed "custodian" UN agency for 21 SDG indicators¹¹, central to food and agriculture, across SDGs 2, 5, 6, 12, 14 and 15, and a contributing agency for six more. FAO will act as facilitator to assist countries with their reporting and to foster strong and coherent institutional and policy environments

Several SDGs are directly relevant to fisheries and aquaculture and to the sustainable development of the sector, and one goal expressly focuses on the oceans (SDG 14 Conserve and sustainably use the oceans, seas and marine resources for sustainable development)¹². Along with SDG 14 targets, sustainable fisheries and aquaculture contribute to multiple objectives including ending poverty (SDG 1), ending hunger, achieving food security and improved nutrition (SDG 2), and promoting sustained, inclusive and sustainable economic growth (SDG 8).

Fisheries and aquaculture are integral to sustainable development and have a key role to play in achieving the objectives set out by the 2030 Agenda. Sustainable Development Goal 14 (Conserve and sustainably use the oceans, seas and marine resources for sustainable development) has clear implications for marine fisheries and aquaculture, providing actionable objectives that require international collaboration. The strong linkages that exist between the SDGs mean that achieving the targets set out in SDG 14 will have positive knock-on effects that are felt across society, and that achieving SDG 14 will be dependent on good progress being made towards the other closely related SDGs. The ten targets of SDG 14 are wide-ranging and diverse, addressing fundamental issues for healthy, sustainable economies. FAO is the custodian agency for the implementation and monitoring of four incidcators under SDG 14:

- 14.4.1: Proportion of fish stocks within biologically sustainable levels
- 14.6.1:- Progress by countries in the degree of implementation of international instruments aiming to combat illegal, unreported and unregulated fishing
- 14.7.1: Sustainable fisheries as a percentage of GDP in small island developing States, least developed countries and all countries
- 14.b.1: progress by countries in the degree of application of a legal/ regulatory/ policy/institutional framework which recognizes and protects access rights for small-scale fisheries

The work of FAO has high relevance to successfully achieving SDG 14, which also includes targets to reduce marine pollution, protect aquatic ecosystems, minimize ocean acidification, develop scientific capacity relevant to fisheries, and improve the implementation of international law pertinent to the sustainable use of oceans.

FAO's action as custodian of SDG indicator 14.4.1

SDG 14.4.1 Proportion of fish stocks within biologically sustainable levels

To know stock abundance, one needs to carry out stock assessment that utilizes:

fish catch statistics fishing effort data biological information

¹¹ See http://www.fao.org/3/a-i6919e.pdf for more about the role of FAO as custodian agency

¹² See table on SDG 14 and related targets and indicators at pages 36-37. More information on the work of FAO with SDG 14 is available at http://www.fao.org/3/a-i7298e.pdf



and fit the data to a population dynamics model.

Fish stocks that have

abundance at or above the level associated with the maximum sustainable yield are counted as \rightarrow biologically sustainable,

otherwise are considered as -> overfished.

FAO is a custodian of SDG14.4.1. Therefore, FAO has to facilitate the process, provide technical support, and build capacity in member countries towards the reporting of stock status. As custodian, FAO is also responsible for collecting data from national sources, for ensuring that data are comparable and aggregated at sub-regional, regional and global levels, and for providing the storyline for the annual global SDG progress report.

FAO has been developing a capacity building plan that will help countries to:

- Understand what SDG 14.4.1 is measuring;
- Know how SDG 14.4.1 is estimated;
- What data and skills are required to estimate SDG 14.4.1;
- · What rough and ready methods are available, their advantages and disadvantages;
- What data sources, tools and infrastructures are available to support assessment;
- Reporting framework rules and monitoring capacity.

FAO's general capacity building plan includes the identification of a selected set of stock assessment methods applicable in Data Limited situations (DLM), the guidelines on the monitoring framework, the development of an e-training curriculum, the convening of a global expert workshop where these methods will be peer reviewed for endorsement by regional experts, and where these experts will be themselves trained as trainers.

FAO has also developed an e-learning course focused on SDG Indicator 14.4.1 - Fish stocks sustainability: "Proportion of fish stocks within biologically sustainable levels". It introduces basic fisheries concepts and definitions, illustrates some technical aspects of classical and data-limited stock assessment and provides detailed guidance on process and tools for the analysis and reporting of the Indicator

The course consists of 5 lessons, ranging from approximately 30 to 60 minutes duration each:

Lesson 1 Introduction to SDG Indicator 14.4.1

Lesson 2 Concepts and process behind the estimations of SDG Indicator 14.4.1


Lesson 3 Estimation of SDG Indicator 14.4.1 from classical stock assessment outputs

Lesson 4 Estimation of SDG Indicator 14.4.1 from data-limited methods (coming soon)

Lesson 5 Guidelines for national reporting of SDG Indicator 14.4.1

Annex 15

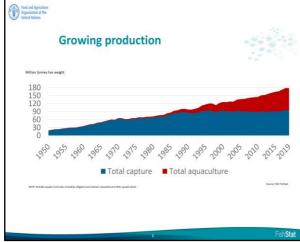
NEW AND UPDATED GLOBAL FRAMEWORKS RELATED TO FISHERY STATISTICS

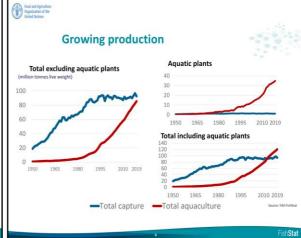







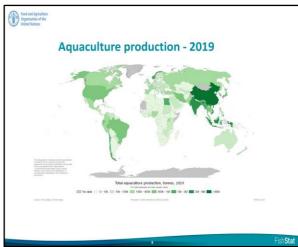





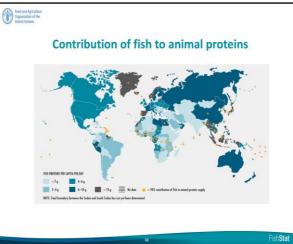







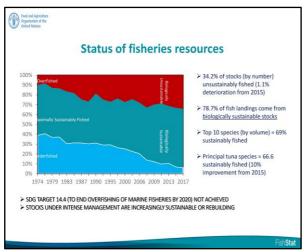





























Why do we collect data?

FAO Code of Conduct for Responsible Fisheries (Code):

"In order to ensure sustainable management of fisheries and to enable social and economic objectives to be achieved, sufficient knowledge of social, economic a institutional factors should be developed through data gathering, analysis and research." (Code Art. 7.4.5)

If we have sufficient knowledge, then we are able to formulate useful policies for the whole fisheries and aquaculture sectors and effective management plans. Fishery policies and management plans should address the fishery and aquaculture sector as a contributor to the food supply and economy at the local and national levels, and as a critical component of the ecosystem. Hence, data collection should **cover all aspects** of a fishery/aquaculture, from the natural resources, via exploitation to the local consumers,



Critical role of statistics

- Knowledge of the status and trends of the sector, not limited to production, but encompassing the entire value chain, is key to both sound policy-making and to assess and track the performance of responsible fisheries management.
- · Fisheries and aquaculture statistics are also essential as a basis for describing the contribution of the sector to national food supply, to the economy (e.g. through the system of national economic accounts), to employment and poverty alleviation
- · The limited availability of information often constrains policy-making and planning
- They need to be accurate, timely and detailed as possible
- Need to use comparable/ international standards



Main issues in data collection


- Technical capacity
 - · Lack of knowledge, utilization of the most suitable methodologies
 - · Skilled human resources, turn over
 - · Lack of appropriate, cost-effective data collection system and information systems to collate, manage, analyze, store and disseminate national statistics and information
- · Recognition of the importance of the sector
 - · Lack of human and financial resources
- Organizational, Governance
 - Limited communication among stakeholders involved on fisheries and aquaculture statistics and information
- · Multiple reporting obligations
 - · There are increasing needs to meet international requirements in terms of variable definitions, classifications, statistical stratification and standards



Quality of statistics received by FAO

- · Quality varies significantly among countries
- · For some countries data look incomplete, especially when cross-checking them with additional/alternative sources
- Problems in particular for inland fisheries, recreational, subsistence fisheries and small scale
- · IUU, transshipments, recreational, subsistence not well covered
- Difficulty to monitor small-scale/artisanal capture fisheries due to the great number of landing sites
- The level of detail by species looks inaccurate or lacking species level identification, leading to miscalculations in production and trade and no reporting for certain groups
- · Lack or missing information or utilization on stock assessment;
- Not regular collection of socio economic data (such as fleet and employment), often done through national frame surveys but not collated and made available, or not shared amongst departments
- Issues with trade of some of the countries: intra-regional trade not well captured







- 3. Coordinating Working Party on Fishery Statistics (CWP)




Coordinating Working Party on Fishery Statistics (CWP)


CWP provides a mechanism for the coordination of fishery statistical programs of regional fishery bodies and other inter-governmental organizations, whose remit relates to fishery statistics


Main purposes

- Continually review fishery statistics requirements for research, policy-making and
- Agree on standard concepts, definitions, classifications and methodologies for the collection and collation of fishery statistics
- · Make proposals for the coordination and streamlining of statistical activities among relevant intergovernmental organizations


















CWP Handbook: scope

- · The intended users of the Handbook are the CWP Member Agencies, national fishery and aquaculture statistics offices, national administrations and other fishery and aquaculture
- · The Handbook is also intended to assist in the development of national standards as logical extensions of the international standards. Authorities considering introducing or revising national statistical systems are requested to ensure that the system developed incorporates a high degree of compatibility with the international standards described in the Handbook.



Revision of ISSCAAP

- International Standard Statistical Classification for Aquatic Animals and Plants
- Widely used for fisheries and aquaculture statistical dissemination and analysis.
- ISSCAAP classifies aquatic commercial species into 50 groups and nine divisions on the basis of their taxonomic, ecological and economic characteristics
- \bullet Currently it does not properly reflect the growing importance of aquaculture
- Task group within CWP
- Revision was presented at the 26 session of CWP in 2019
- · It was approved, but not endorsed yet as there are a few pending issues to be solved, including numbering



Revision of ISSCAAP

- The proposal took into consideration:
 - taxonomic classification of aquatic species
 - type of water as natural habitat of the species according to the salinity (freshwater vs marine water)
 - behaviour and economic importance of the species
 - feeding habit of the aquatic animal species



Revision of ISSCAAP (changes in red)

1 Freshwater fishes

- · Carps, barbels, river suckers
- · Loaches and hillstream loaches
- Tilapias and other cichlids
- Freshwater catfishes · Freshwater perches and basses
- Snakeheads
- Characins
- · Swamp eels and spiny eels
- Miscellaneous freshwater fishes

2 Diadromous and euryhaline fishes

- · Sturgeons, paddlefishes
- Anguilla eels (instead of river eels)
- · Salmons, trouts, smelts
- Shads
- · Milkfish, mullets
- Euryhaline puffer fishes
- Miscellaneous diadromous and euryhaline fishes



Revision of ISSCAAP (changes in red)


- · 3 Marine fishes
- 31 Flounders, halibuts, soles and other flatfishes
- · 32 Cods, hakes, haddocks
- 33 Miscellaneous coastal fishes
- 34 Miscellaneous demersal fishes
- 35 Herrings, sardines, anchovies · 36 Tunas, bonitos, billfishes
- · 37 Miscellaneous pelagic fishes
- 38 Sharks, rays, chimaeras
- 39 Marine fishes not identified
- 4 Crustaceans
- Freshwater shrimps and prawns
- Freshwater crayfishes
- Miscellaneous freshwater crustaceans
- Marine crabs, sea-spiders
- · Lobsters, spiny-rock lobsters
- · King crabs, squat-lobsters
- . Marine shrimps and prawns
- Krill, marine planktonic crustaceans
- Miscellaneous marine crustaceans



Revision of ISSCAAP (changes in red)

5 Molluscs

- 51 Freshwater molluscs
- 52 Abalones, winkles, conchs and other sea snails
- 53 Oysters
- 54 Sea Mussels
- 55 Scallops, pectens
- 56 Clams, cockles, arkshells and other bivalves
- 57 Squids, cuttlefishes, octopuses
- 58 Miscellaneous marine molluscs
- 6 Whales, seals and other aquatic mammals
- 61 Blue-whales, fin-whales
- 62 Sperm-whales, pilot-whales
- 63 Eared seals, hair seals, walruses · 64 Miscellaneous aquatic mammals





CWP - Preliminary categorization of farming methods

- At CWP 26, a preliminary structured list of aquaculture farming systems (culture methods) was presented as baseline information and reference to update the international aquaculture farming systems classification in use since the 1980s.
- The list is structured with hierarchy levels under 12 categories based on a set of criteria and consideration

FishStat



CWP - Preliminary categorization of farming methods

- 1. Earthen ponds
- 2. Tanks and raceways
- 3. Man-made and semi man-made water bodies
- 4. Lakes, lagoons and other natural water bodies
- 5. Cages
- · 6. Pens and enclosures
- 7. RAS (recirculating aquaculture systems)
- 8. Rice-Fish culture and integration with other aquatic crop plantation
- 9. Culture methods for shelled molluscs
- 10. Culture methods for seaweeds
- 11. Culture methods for microalgae
- 12. Other culture methods



ISSCFV

International Standard Statistical Classification of Fishing Vessels

Under the ISSCFV, the CWP adopted three classifications

the International Standard Statistical Classification of Fishery Vessels **by Gross Register Tonnage (GRT) Categories**, based on the Gross Register Tonnage of the vessels; this was approved by the CWP in 1977

the International Standard Statistical Classification of Vessels ${\bf by\ Length\ Classes},$ approved by CWP in 1982;

the International Standard Statistical Classification of Fishery Vessels **by Vessel Types**, based on the type of gear used by the vessels; approved by the CWP in 1984

FishSt



ISSCFV by Vessel types

The classification was revised in 2005, further amended in 2007 and 2019 and finally endorsed at CWP 26 in 2019

For the revised structure, careful emphasis was made that the ISSCFV categories should be based on consideration of vessel structural characteristics, while modernizing some categories to better reflect vessel types currently used in fisheries.

The classification also moved to a two-level hierarchy and this allowed for the streamlining of the classification to be accomplished while the creation of a flexible third level that can be customized allows for specific vessel types to be accommodated, as needed.

In this way local vessel type categories can be implemented by the countries to meet their needs while still freeing the classification from becoming too broad in order to cover all eventualities



ISSCFV by Vessel types: categories

Fishing Vessels

Trawlers
Purse seiners
Seiners (other)
Dredgers
Lift netters
Gillnetters
Trap setters
Longliners
Line vessels (oth

Longliners
Line vessels (other)
Multipurpose vessels
Recreational fishing vessels
Other fishing vessels

Vessels supporting fishing related activities

Fishery research and survey vessels Patrol vessels Fishery training vessels Vessels supporting fishing related activities

For each category, there are different sub-categories

Fish**Stat**

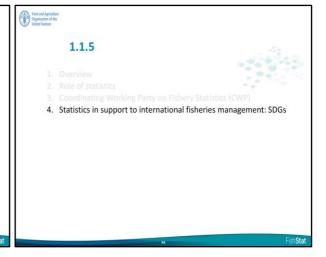




Ad-hoc TG on catch concepts Ad-hoc TG on reference harmonization standard Ad-hoc TG on fishing effort concepts


Ad-hoc TG on best practices for streamlining statistical data workflow, with a focus on confidentiality issues

Ad-hoc TG on the revision of the aquaculture section of the Handbook including farming systems classification









































Annex 16

REVISION OF THE "REGIONAL FRAMEWORK FOR FISHERY STATISTICS OF SOUTHEAST ASIA" AND "EXPLANATORY NOTES OF THE FISHERY STATISTICAL BULLETIN OF SOUTHEAST ASIA" (GENERAL PARTS)

A. REGIONAL FRAMEWORK FOR FISHERY STATISTICS OF SOUTHEAST ASIA

This part of the document is based on "**topic I - topic III 3.2**" of the "Regional Framework For Fishery Statistics of Southeast Asia" which was adopted by the SEAFDEC Council during its 40th Meeting in 2008, and includes some amendments proposed by SEAFDEC and inserted as underlined text. It should be noted that the remaining parts of the document, *i.e.* **topic III 3.3 onwards** would be discussed during the subsequent RTCs (planned in 2022 and 2023) in order to complete the revision of the whole "Regional Framework."

I. BACKGROUND AND IMPORTANCE OF THE REGIONAL FRAMEWORK

In Southeast Asia, the importance of fishery statistics has been widely accepted as a tool in providing the basic foundation that is crucial to the formulation of national fisheries policies as well as national management frameworks and actions or even as basis for understanding the status and condition of the fishery resources. As basic structures to facilitate development planning and management of fisheries, the fishery statistical items and data set collected by countries could vary based on the priority needs and objectives of the countries. In addition, the complexity or extent of the respective countries' national fishery statistical systems including the frameworks for collecting the national fishery statistics also depend on available resources, *i.e.* financial, institutional and human capacity.

In order to consolidate the factors that could minimize the differences in the current national statistical systems of the countries in Southeast Asia, SEAFDEC has initiated the revision of the Regional Framework so that this could better serve as a basic requirement (minimum requirement) for compiling fishery statistics and information that could be easily achieved by the countries in the region. Moreover, the need to strengthen and improve the countries' national fishery statistics has been highlighted in the regional policy of the ASEAN and SEAFDEC, *i.e.* the ASEAN-SEAFDEC Resolution and Plan of Action on Sustainable Fisheries for Food Security in the New Millennium (ResPoA 2001), the ASEAN-SEAFDEC Resolution and Plan of Action on Sustainable Fisheries for Food Security for the ASEAN Region Towards 2020 (RES&POA-2020), and the subsequent RES&POA-2030. SEAFDEC therefore considered it necessary to address the common issues, problems and constraints through regional cooperation and collective actions under a regional framework in order that this can serve as basis for development planning and management of the region's fisheries. Furthermore, considering the recent developments in the fisheries sector of Southeast Asia, revision of the Regional Framework is deemed necessary to enhance the usefulness of the framework for fishery statistics for Southeast Asia.

The compilation of fishery statistics in Southeast Asia has been regularly pursued by SEAFDEC since 1978 initially through the publication "Fishery Statistical Bulletin for the South China Sea Area." However, the escalating situation in fisheries practices in the region and the new geo-political set-up of the ASEAN, has made it necessary to revise the existing framework of the regional fishery statistics and the usage of the Bulletin. In accordance with the policy directives given at the 36th Meeting of SEAFDEC Council in 2004, the SEAFDEC Secretariat organized a series of Regional Technical Consultations (RTC) with the Member Countries to develop a new framework for fishery statistics of Southeast Asia. The draft new Regional Framework was endorsed by the SEAFDEC Council at its 37th Meeting in 2005.

The draft of the new Regional Framework for Fishery Statistics of Southeast Asia developed by SEAFDEC was supported by the Member Countries at the RTC on Fishery Statistics and Information in December 2007. The Member Countries also agreed to adopt the new and improved framework as it contains the minimum requirements for the compilation national fishery statistics. The Regional Framework was endorsed by SEAFDEC Council at its 40th Meeting in April 2008 and subsequently, was also endorsed by the ASEAN



Sectoral Working Group on Fisheries (ASWGFi) at its 16th Meeting in May 2008. The new Regional Framework, which includes major changes in the "area of coverage" and "statistical usage" to be consistent with the areas of competence of SEAFDEC as well as on the "standard definitions and classifications" to be consistent with the current regional requirements, has also been harmonized with the international standards. The new Regional Framework would play the major role of enhancing the regional collaborative framework on fishery statistics to facilitate wider sharing of data and information, as well as of providing the necessary inputs for the compilation of the Fishery Statistical Bulletin of Southeast Asia produced by SEAFDEC starting in 2008 that replaced the Fishery Statistical Bulletin for the South China Sea Area which was produced from 1978 to 2007.

It should be noted that this revision of the Regional Framework is in line with the Plan of Action on Sustainable Fisheries for Food Security for the ASEAN Region Towards 2030 which was adopted in 2020 and included the provision on the need to "Enhance regional fishery information systems and mechanisms to facilitate sharing, exchange and compilation of statistics and information required at the sub-regional and regional level, and apply where appropriate, regionally standardized definitions and classifications for statistical data to facilitate regional compilation, analysis, and data exchange." Furthermore, considering that after the development of the Regional Framework in 2008 there have been several changes in global frameworks and standards related to fishery statistics as well as the inclusion of additional statistics to enhance the usage of the Fishery Statistical Bulletin compiled by SEAFDEC for the benefit of the region. The Regional Framework was therefore reviewed in consultation with the ASEAN Member States, and the revised version of the Regional Framework was adopted by the SEAFDEC Council at its 56th Meeting in 2024 (to be finalized).

II. PURPOSE AND USAGE

The SEAFDEC Council at its 36th Meeting in 2004 deemed it necessary to improve the compilation of regional fishery statistics and directed the SEAFDEC Secretariat to revise the framework of the compilation considering the new geo-political set-up of the ASEAN, the changing situation of the region's fisheries as well as the differences in the current national statistical systems. Thus, the new Framework was developed to focus on the basic requirements that can be possibly achieved by the countries in the region without putting much burden on the national agencies responsible for the collection and compilation of fishery statistics. Furthermore, it is also deemed necessary that the new framework is harmonized with those of relevant international norms and standards in order to facilitate statistics compilation, analysis, and data exchange not only within the region but also at the global level, as well as enhance the usage of the statistics to support policy planning and management of fisheries toward the sustainability.

2.1 Minimum Requirements for Fishery Statistics of Southeast Asia

As envisaged, the revision of the Regional Framework would give many benefits to the ASEAN countries. Since the Regional Framework is considered as the "Minimum Requirement for Fishery Statistics of Southeast Asia," its adoption would be beneficial to the countries in the region as it could be used as guide that facilitates a long-term improvement of their fishery statistics at the national level, provides better understanding and clear picture of the fisheries sector specifically in terms of the minimum requirements of fishery statistics, and advocates the harmonized standards and definitions in order to correspond to regional requirements and conform with international standards.

2.2 Frameworks of Inputs for the Development of International Norms and Standards

Since the revised and unified Regional Framework contains the minimum requirements for the compilation of fishery statistics as well as the standards embodying the regional requirements, it could also be used in gathering inputs for the international development of norms and standards for fishery statistics. Harmonization of standard definitions and classifications reflecting the multi-species/gear tropical fisheries nature of Southeast Asia would facilitate the sharing of fishery statistics and information in the region as well as contributing to similar development at the global level. Therefore, improvement of the framework as well as the standard definitions and classification of fishery statistics through the revision of the Regional Framework could very well support such endeavors.

2.3 Enhanced Sharing of Fishery Information

The standardized definitions and classification of fishery statistics under this Regional Framework could facilitate the sharing and exchange of fishery statistics and information among the countries in the region. Many countries in the region have already established their respective national fishery statistical standards. In some countries, such standards may have already been reviewed and improved to conform to the standards as well as definitions and classifications of fishery statistics at the international and regional levels such as those of the FAO and SEAFDEC. However, since this might not be the case for the other countries, harmonization of the varying systems is deemed necessary as this would eventually lead to the continuous sharing of fishery statistics and information in the region thus, contributing largely to the global effort of establishing the real picture of the fisheries in the whole world.

III. COVERAGE

3.1 Statistical Coverage

The Regional Framework for Fishery Statistics of Southeast Asia covers the fishery statistics on Production; Fishing Vessels; Fishing Units; Fishers and Fish Farmers; Fish Price; Fish Processing; and Fish Trade. Production (landings) cover fishes, crustaceans, molluscs, seaweeds, and other aquatic animals and plants taken for all purposes (marine and inland capture fisheries and aquaculture) by all classes of fishing units and aquaculture activities operating in marine, brackishwater and freshwater areas, in appropriate geographical categories.

3.2 Geographical Coverage

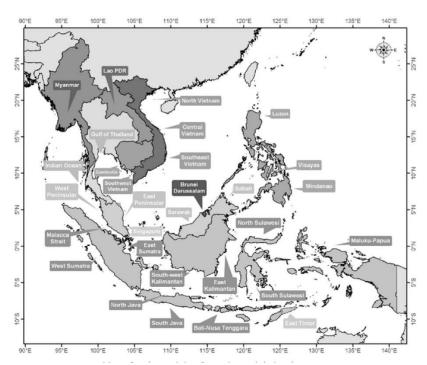
The data also cover all production by commercial and small-scale fisheries and aquaculture activities in freshwater, brackishwater and marine waters from the designated FAO Fishing Area 57 (Indian Ocean, Easter), 71 (Pacific, Western Cetral), 61 (Pacific, Northwest), and 04 (Asia, Inland Water).

The countries and sub-areas to be used in marine fishery statistics are shown in the table and map below. The sub-areas used in the Regional Framework are established in consistent with the FAO Fishing Areas, as shown in the detailed map and described in **Appendix 1**.

Countries	Sub-areas (adopted in 2008)	Sub-areas (proposed change)
Brunei Darussalam		Brunei Muara
		Kuala Belait
		Tutong
		Temburing
Cambodia		
Indonesia	West Sumatra	
	South Java	
	Malacca Strait	
	East Sumatra	
	North Java	
	Bali-Nusa Tenggara	
	South-west Kalimantan	
	East Kalimantan	



	South Sulawesi	
	North Sulawesi	
	Maluku-Papua	
Lao PDR		
Malaysia	West Coast of Penisular Malaysia	West Coast of Peninsular
<u>-</u>	East Coast of Penisular Malaysia	East Coast of Peninsular
	Sabah	Sabah
	Sarawak	Sarawak
		Labuan
Myanmar		Taninthayi
-		Mon
		Yangon
		Rakhine
		Ayeyarwady
Philippines	Luzon	
	Visayas	
	Mindanao	
Singapore		
Thailand	Gulf of Thailand	
	Indian Ocean	
Timor Leste		
Viet Nam	North Vietnam	
	Central Vietnam	
	Southeast Vietnam	
	Southeast Vietnam	



Map of Southeast Asian Countries and their sub-areas (map to be revised based on revised sub-areas)

(Additional Parts of the Framework on 3.3.4 Statistics on Fish Processing; and 3.3.5 Statistics on Fish Trade would be discussed under sub-agenda:)

B. EXPLANATORY NOTES OF THE FISHERY STATISTICAL BULLETIN OF SOUTHEAST ASIA

This part of the document is based on "**topic I**" of the current "Explanatory Notes" of the "Fishery Statistical Bulletin of Southeast Asia," with some amendments proposed by SEAFDEC inserted as underlined text. The remaining part (**topic II**) of the Explanatory Notes would be modified by SEAFDEC corresponding to the relevant parts of the revised "Regional Framework" once this is finalized and adopted by the SEAFDEC Council.

1. GENERAL NOTES

1.1 Data Sources

Data and information available from various sources could be used as inputs for the Fishery Statistical Bulletin. These include the data collected through statistical surveys, as well as records from government and semi-governmental organizations. In addition, data and information derived from new statistical techniques or small-scale surveys could also be used to provide inputs to the Fishery Statistical Bulletin.

1.2 Incomplete Data

Although it is desirable that standardized and complete data be supplied for the Fishery Statistical Bulletin; data that may not be entirely compatible with the coverage, definition and classification but could be useful should also be reported by the countries, provided that the extent of incompleteness is indicated as a footnote.

1.3 Time Reference

The reference period unit normally used in fishery statistics that will be compiled annually is the calendar year, the period between <u>1 January and 31 December</u> of the reporting year. In cases where a country is unable to supply the statistics of the reporting year by the timeline as indicated, the latest data available may be given, provided that the year to which the data belongs is indicated in the space provided.

1.4 Unit of Measurement

Unit of measurement used in the Bulletin are standardized as follows:

Fishery production statistics in quantity are reported <u>in tonnes</u>, except ornamental fish and reptiles which are reported in pieces or numbers.

Fishery production statistics in value are reported in <u>USD</u> 1,000. ¹

Fish prices are reported in USD/kg

1.5 Standard Symbols and Abbreviations

The following standard symbols and abbreviations are used throughout the tables in the Fishery Statistical Bulletin:

	=	Not available
-	=	Magnitude is zero or not applicable
0	=	Magnitude is insignificant, i.e. less than half of the measurement
t	=	tonnes
<u>USD</u> 1,000	=	1,000 dollars in U.S. currency
No.	=	Number
Q	=	Quantity
V	=	Value

¹ In reporting production in value, the amount reported in the national currencies should be converted to USD. Reference on the conversion from local currencies to a common standard should be based on the "ASEAN Statistical Yearbook"



IV. REQUIRED CONSIDERATION BY THE RTC:

- To consider and provide comments on revised part of the Regional Framework For Fishery Statistics Of Southeast Asia (topic I topic III 3.2)
- To provide updated information on country's Fishing Area (based on Appendix I)
- To consider and provide comments on revised part of the Explanatory Notes of the Fishery Statistical Bulletin of Southeast Asia (topic I)

Appendix 1 of Annex 16

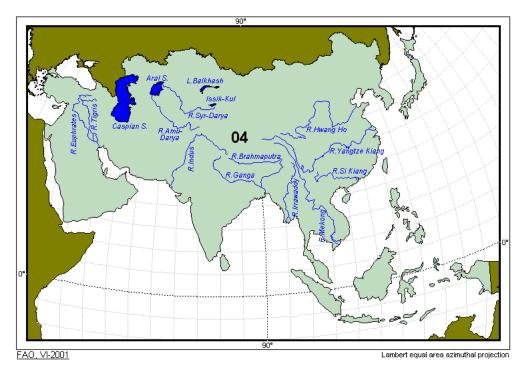
CLASSIFICATION OF FIAHING AREAS

The fishing areas of the Southeast Asian region, established for fishery statistical purposes, consist of inland and marine fishing areas, which is consistent with the definition and classification of capture fisheries. These are standardized in accordance with the FAO Major Fishing Areas, the boundaries of which were determined in consultation with international fishery agencies taking into account various considerations, including:

- (i) the boundary of national regions and the natural divisions of oceans and seas;
- (ii) the boundaries of adjacent statistical fisheries bodies already established in intergovernmental conventions and treaties;
- (iii) existing national practices;
- (iv) national boundaries;
- (v) the longitude and latitude grid system;
- (vi) the distribution of the aquatic fauna; and
- (vii) the distribution of the resources and the environmental conditions within an area.

1. Inland Fishing Areas

All inland waters of the Southeast Asian countries are identified under Area 04 (Asia, Inland Water). There is no sub-area for Asia (Fishing Area 04) that is recognized for the collection of catch and effort data for the Southeast Asian region. The data presented by Lao PDR, which is the sole landlocked country in the region, are therefore reported under Area 04 only.



Area 04, Asia-Inland Waters

2. Marine Fishing Areas

The marine fishing areas of the Southeast Asian countries are identified under Area 57 (Indian Oceans, Eastern), Area 71 (Pacific, Western Central) and Area 61 (Pacific, Northwest). Countries and their sub-areas to be used in marine fishery statistics are as follows:



	Countries	Sub-areas (adopted in 2008)	FAO Marine	SEAFDEC
			Fishing Area	Sub-areas
a)	Brunei Darussalam		71	71i
			71	71b
b)	Cambodia		57,71	
c)	Indonesia	West Sumatra	57	57e
		South Java	57	57e
		Malacca Strait	57,71	57d, 71k
		East Sumatra	71	71k
		North Java	71	71k
		Bali-Nusa Tenggara	57	57f
		South-west Kalimantan	71	71k
		East Kalimantan	71	71k
		South Sulawesi	71	71k
		North Sulawesi	71	71k
		Maluku-Papua	71	71k
d)	Malaysia	•	57,71	
	•	West Coast of Peninsular Malaysia	57	57c
		East Coast of Peninsular Malaysia	71	71e
		Sabah	71	71f
		Sarawak	71	71g
e)	Myanmar		57	57a
f)	Philippines	Luzon	71	71j
		Visayas	71	71j
		Mindanao	71	71j
g)	Singapore		71	71h
h)	Thailand	Gulf of Thailand	71	71a
·		Indian Ocean	57	57b
i)	Timor Leste		57	57g
j)	Viet Nam	North Vietnam	61	61a
		Central Vietnam	61	61b
		Southeast Vietnam	71	71c
		Southeast Vietnam	71	71d

Area 57 (Indian Ocean, Eastern)

Under fishing area 57, marine fishery statistics such as production, species, fishing gear, fishing vessel, fishing units, etc. will be collected and reported within the Exclusive Economic Zone² (EEZ) of each country.

To facilitate the reporting of the fishery statistics by each concerned country, the fishing area 57 in the Southeast Asian region can be divided into 6 sub-areas, which correspond to the existing EEZs of Myanmar, Thailand, Malaysia and Indonesia. The sub-areas under area 57 are as follows:

Sub-area 57 a: Marine fishing area of Myanmar

Sub-area 57 b: Marine fishing area of Thailand (Indian Ocean)

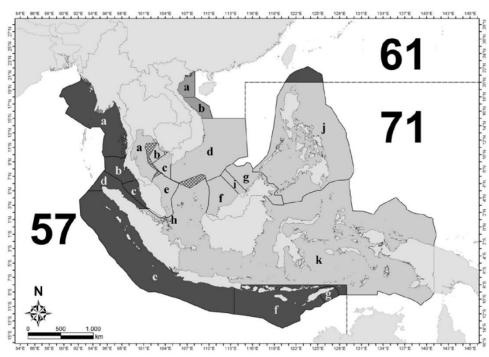
Sub-area 57 c: Marine fishing area of Malaysia (West Coast of Peninsular Malaysia)

Sub-area 57 d: Marine fishing area of Indonesia (Malacca Strait)

Sub-area 57 e: Marine fishing area of Indonesia (West Sumatra and South Java)

Sub-area 57 f: Marine fishing area of Indonesia (Bali-Nusa Tenggara)

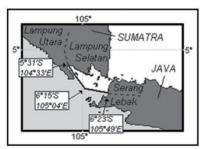
Exclusive Economic Zone (EEZ) is; (1) a zone under national jurisdiction (up to 200-nautical miles wide) declared in line with the provisions of the 1982 United Nations Convention on the Law of the Sea, within which the coastal State has the right to explore and exploit, and the responsibility to conserve and manage the living and non-living resources; and (2) the area adjacent to a coastal State which encompasses all waters between (a) the seaward boundary of that State, (b) a line on which each point is 200 nautical miles (370.40 km) from the baseline of which the territorial sea of the coastal State is measured (except when other international boundaries need to be accommodated), and (c) the maritime boundaries agreed between that State and the neighboring states



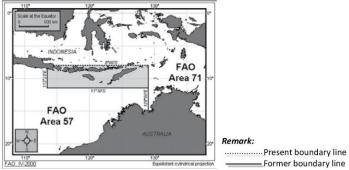
Fishing areas 57, 71 and 67, with the respective Sub-areas

Boundaries between Areas 57 and 71

- 1. At the Strait of Malacca, the areas bounded by a line commencing from East Sumatra and across the strait at 2°30′N latitude to meet the West Coast of Peninsular Malaysia.
- 2. At the marine waters between Sumatra and Java, the areas bounded by a line commencing on the coast of Sumatra at the boundary between the District of Lampung Utara and the District of Lampung Selatan at 5°31′S latitude, 104°33′E longitude. The boundary is running along a rhomb line between Cape Tjuku Redak on the mainland of Sumatra and Cape Batu Kebucung on the Island of Tebuan to the position 6°15'S latitude, 105°04'E longitude; then along a rhomb line between Cape Parat on the Island of Panaitan and the southeastern tip of the Island of Rakarta to the western coast of Java at the boundary between the District of Lebak and the District of Serang at 6°23'S latitude, 105°49'E longitude.
- 3. At the marine waters of Java and Bali-Nusa Tenggara, the areas bounded by a line commencing from 8°00'S latitude starting from the coast of South Java at Surabaya and running east to meet at 129°00'E longitude; thence running due south until meeting Northern coast of Australia. The area under the line is recognized as the fishing area 57 whereas those above the line are accepted as part of fishing area 71.



Boundary line for the Areas 57 and 71 at the marine waters between Sumatra and Java



Boundary line for the Area 57 and 71 at the marine waters of South Java and Bali-Nusa Tenggara

Area 71 (Pacific, Western Central)

Under fishing area 71, marine fishery statistics such as production, species, fishing gear, fishing vessel, fishing units, etc. will be collected and reported within the Exclusive Economic Zone (EEZ) of each country. There are 8 Southeast Asian countries identified under fishing area 71 covering Brunei Darussalam, Cambodia, Indonesia, Malaysia, Philippines, Singapore, Thailand, and Viet Nam. To facilitate reporting of the fishery statistics by each concerned country, the fishing area can be divided into 11 sub-areas corresponding to the existing EEZ of these countries. The sub-areas under area 71 are as follows.

Sub-area 71 a: Marine fishing area of Thailand (Gulf of Thailand)

Sub-area 71 b: Marine fishing area of Cambodia

Sub-area 71 c: Marine fishing area of Vietnam (Southwest Viet Nam)

Sub-area 71 d: Marine fishing area of Vietnam (Southeast Viet Nam)

Sub-area 71 e: Marine fishing area of Malaysia (East Coast of Peninsular Malaysia)

Sub-area 71 f: Marine fishing area of Malaysia (Sabah)

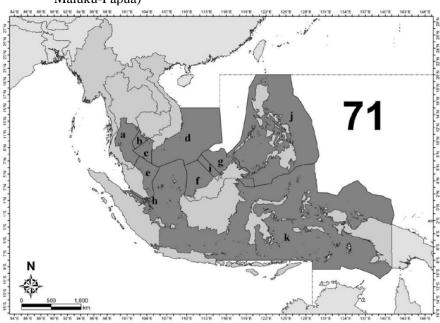
Sub-area 71 g: Marine fishing area of Malaysia (Sarawak)

Sub-area 71 h: Marine fishing area of Singapore

Sub-area 71 i: Marine fishing area of Brunei Darussalam

Sub-area 71 j: Marine fishing area of the Philippines (Luzon, Visayas, Mindanao)

Sub-area 71 k: Marine fishing area of Indonesia (East Sumatra, North Java, Bali-Nusa Tenggara, South-West Kalimantan, East Kalimantan, South Sulawesi, North Sulawesi, Maluku-Papua)

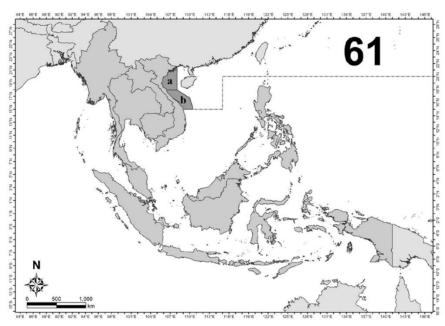


Sub-areas of Fishing Area 71 (Pacific, Western Central)

Area 61 (Pacific, Northwest)

Under fishing area 61, the marine fishery statistics such as production, species, fishing gear, fishing vessel, fishing units, etc. will be collected and reported within the Exclusive Economic Zone (EEZ) of each concerned country, although here, there is only one country identified under fishing area 61, which is Viet Nam. The fishing area 61 can be divided into 2 sub-areas as follows:

Sub-area 61 a: Marine fishing area of Viet Nam (North Viet Nam) Sub-area 61 b: Marine fishing area of Viet Nam (Central Viet Nam)



Sub-areas of the Fishing Area 61 (Pacific, Northwest)

REVISION OF THE "REGIONAL FRAMEWORK FOR FISHERY STATISTICS OF SOUTHEAST ASIA" AND "EXPLANATORY NOTES OF THE FISHERY STATISTICAL BULLETIN OF SOUTHEAST ASIA" (GENERAL PARTS)

(as agreed at the 1st RTC in 2021)

A. REGIONAL FRAMEWORK FOR FISHERY STATISTICS OF SOUTHEAST ASIA

I. BACKGROUND AND IMPORTANCE OF THE REGIONAL FRAMEWORK

In Southeast Asia, the importance of fishery statistics has been widely accepted as a tool in providing the basic foundation that is crucial to the formulation of national fisheries policies as well as national management frameworks and actions or even as basis for understanding the status and condition of the fishery resources. As basic structures to facilitate development planning and management of fisheries, the fishery statistical items and data set collected by countries could vary based on the priority needs and objectives of the countries. In addition, the complexity or extent of the respective countries' national fishery statistical systems including the frameworks for collecting the national fishery statistics also depend on available resources, *i.e.* financial, institutional and human capacity.

In order to consolidate the factors that could minimize the differences in the current national statistical systems of the countries in Southeast Asia, SEAFDEC has initiated the revision of the Regional Framework so that this could better serve as a basic requirement (minimum requirement) for compiling fishery statistics and information that could be easily achieved by the countries in the region. Moreover, the need to strengthen and improve the countries' national fishery statistics has been highlighted in the regional policy of the ASEAN and SEAFDEC, *i.e.* the ASEAN-SEAFDEC Resolution and Plan of Action on Sustainable Fisheries for Food Security in the New Millennium (ResPoA 2001), the ASEAN-SEAFDEC Resolution and Plan of Action on Sustainable Fisheries for Food Security for the ASEAN Region Towards 2020 (RES&POA-2020), and the subsequent RES&POA-2030. SEAFDEC therefore considered it necessary to address the common issues, problems and constraints through regional cooperation and collective actions under a regional framework in order that this can serve as basis for development planning and management of the region's fisheries. Furthermore, considering the recent developments in the fisheries sector of Southeast Asia, revision of the Regional Framework is deemed necessary to enhance the usefulness of the framework for fishery statistics for Southeast Asia.

The compilation of fishery statistics in Southeast Asia has been regularly pursued by SEAFDEC since 1978 initially through the publication "Fishery Statistical Bulletin for the South China Sea Area." However, the escalating situation in fisheries practices in the region and the new geo-political set-up of the ASEAN, has made it necessary to revise the existing framework of the regional fishery statistics and the usage of the Bulletin. In accordance with the policy directives given at the 36th Meeting of SEAFDEC Council in 2004, the SEAFDEC Secretariat organized a series of Regional Technical Consultations (RTC) with the Member Countries to develop a new framework for fishery statistics of Southeast Asia. The draft new Regional Framework was endorsed by the SEAFDEC Council at its 37th Meeting in 2005.

The draft of the new Regional Framework for Fishery Statistics of Southeast Asia developed by SEAFDEC was supported by the Member Countries at the RTC on Fishery Statistics and Information in December 2007. The Member Countries also agreed to adopt the new and improved framework as it contains the minimum requirements for the compilation national fishery statistics. The Regional Framework was endorsed by SEAFDEC Council at its 40th Meeting in April 2008 and subsequently, was also endorsed by the ASEAN Sectoral Working Group on Fisheries (ASWGFi) at its 16th Meeting in May 2008. The new Regional Framework, which includes major changes in the "area of coverage" and "statistical usage" to be consistent with the areas of competence of SEAFDEC as well as on the "standard definitions and classifications" to be consistent with the current regional requirements, has also been harmonized with the international standards. The new Regional Framework would play the major role of enhancing the regional collaborative framework on fishery statistics to facilitate wider sharing of data and information, as well as of providing the necessary inputs for the compilation of the Fishery Statistical Bulletin of Southeast Asia produced by SEAFDEC starting in 2008 that replaced the Fishery Statistical Bulletin for the South China Sea Area which was produced from 1978 to 2007.



It should be noted that this revision of the Regional Framework is in line with the Plan of Action on Sustainable Fisheries for Food Security for the ASEAN Region Towards 2030 which was adopted in 2020 and included the provision on the need to "Enhance regional fishery information systems and mechanisms to facilitate sharing, exchange and compilation of statistics and information required at the sub-regional and regional level, and apply where appropriate, regionally standardized definitions and classifications for statistical data to facilitate regional compilation, analysis, and data exchange." Furthermore, considering that after the development of the Regional Framework in 2008 there have been several changes in global frameworks and standards related to fishery statistics as well as the inclusion of additional statistics to enhance the usage of the Fishery Statistical Bulletin compiled by SEAFDEC for the benefit of the region. The Regional Framework was therefore reviewed in consultation with the ASEAN Member States, and the revised version of the Regional Framework was adopted by the SEAFDEC Council at its 56th Meeting in 2024 (to be finalized).

II. PURPOSE AND USAGE

The SEAFDEC Council at its 36th Meeting in 2004 deemed it necessary to improve the compilation of regional fishery statistics and directed the SEAFDEC Secretariat to revise the framework of the compilation considering the new geo-political set-up of the ASEAN, the changing situation of the region's fisheries as well as the differences in the current national statistical systems. Thus, the new Framework was developed to focus on the basic requirements that can be possibly achieved by the countries in the region without putting much burden on the national agencies responsible for the collection and compilation of fishery statistics. Furthermore, it is also deemed necessary that the new framework is harmonized with those of relevant international norms and standards in order to facilitate statistics compilation, analysis, and data exchange not only within the region but also at the global level, as well as enhance the usage of the statistics to support policy planning and management of fisheries toward sustainability.

2.1 Minimum Requirements for Fishery Statistics of Southeast Asia

As envisaged, the revision of the Regional Framework would give many benefits to the ASEAN countries. Since the Regional Framework is considered as the "Minimum Requirement for Fishery Statistics of Southeast Asia," its adoption would be beneficial to the countries in the region as it could be used as guide that facilitates a long-term improvement of their fishery statistics at the national level, provides better understanding and clear picture of the fisheries sector specifically in terms of the minimum requirements of fishery statistics, and advocates the harmonized standards and definitions in order to correspond to regional requirements and conform with international standards.

2.2 Frameworks of Inputs for the Development of International Norms and Standards

Since the revised and unified Regional Framework contains the minimum requirements for the compilation of fishery statistics as well as the standards embodying the regional requirements, it could also be used in gathering inputs for the international development of norms and standards for fishery statistics. Harmonization of standard definitions and classifications reflecting the multi-species/gear tropical fisheries nature of Southeast Asia would facilitate the sharing of fishery statistics and information in the region as well as contributing to similar development at the global level. Therefore, improvement of the framework as well as the standard definitions and classification of fishery statistics through the revision of the Regional Framework could very well support such endeavors.

2.3 Enhanced Sharing of Fishery Information

The standardized definitions and classification of fishery statistics under this Regional Framework could facilitate the sharing and exchange of fishery statistics and information among the countries in the region. Many countries in the region have already established their respective national fishery statistical standards. In some countries, such standards may have already been reviewed and improved to conform to the standards as well as definitions and classifications of fishery statistics at the international and regional levels such as those of the FAO and SEAFDEC. However, since this might not be the case for the other countries, harmonization of the varying systems is deemed necessary as this would eventually lead to the continuous sharing of fishery statistics and information in the region thus, contributing largely to the global effort of establishing the real picture of the fisheries in the whole world.

III. COVERAGE

3.1 Statistical Coverage

The Regional Framework for Fishery Statistics of Southeast Asia covers the fishery statistics on Production; Fishing Vessels; Fishing Units; Fishers and Fish Farmers; Fish Price; Fish Processing; and Fish Trade. Production (landings) cover fishes, crustaceans, molluscs, seaweeds, and other aquatic animals and plants taken for all purposes (marine and inland capture fisheries and aquaculture) by all classes of fishing units and aquaculture activities operating in marine, brackishwater and freshwater areas, in appropriate geographical categories.

3.2 Geographical Coverage

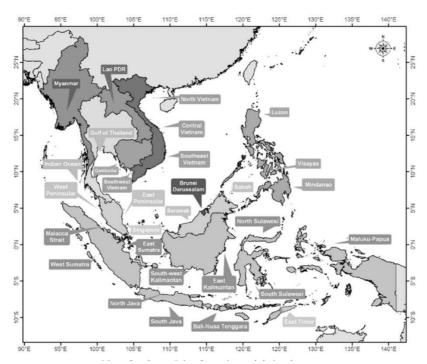
The data also cover all production by commercial and small-scale fisheries and aquaculture activities in freshwater, brackishwater and marine waters from the designated FAO Fishing Area 57 (Indian Ocean, Eastern), 71 (Pacific, Western Central), 61 (Pacific, Northwest), and 04 (Asia, Inland Water).

The countries and sub-areas to be used in marine fishery statistics are shown in the table and map below. The sub-areas used in the Regional Framework are established in consistent with the FAO Fishing Areas, as shown in the detailed map and described in **Appendix 1**.

	Countries	Sub-areas (adopted in 2008)	Sub-areas
			(as updated at the 1st RTC)
a)	Brunei Darussalam		Brunei Muara
			Kuala Belait
			Tutong
			Temburong
b)	Cambodia		
c)	Indonesia	West Sumatra	(To be confirmed)
		South Java	
		Malacca Strait	
		East Sumatra	
		North Java	
		Bali-Nusa Tenggara	
		South-west Kalimantan	
		East Kalimantan	
		South Sulawesi	
		North Sulawesi	
		Maluku-Papua	
d)	Lao PDR	·	
e)	Malaysia	West Coast of Penisular Malaysia	West Coast of Peninsular
			Malaysia
		East Coast of Penisular Malaysia	East Coast of Peninsular Malaysia
		Sabah	Sabah
		Sarawak	Sarawak
			Labuan
f)	Myanmar		Tanintharyi
			Mon
			Yangon
			Rakhine
			Ayeyarwady (To be confirmed)
g)	Philippines	Luzon	Luzon
	•	Visayas	Visayas
		Mindanao	Mindanao
h)	Singapore		
i)	Thailand	Gulf of Thailand	Gulf of Thailand
		Indian Ocean	Indian Ocean
j)	Timor Leste		



k) Viet Nam	North Vietnam	North Vietnam
	Central Vietnam	Central Vietnam
	Southwest Vietnam	Southwest Vietnam
	Southeast Vietnam	Southeast Vietnam



Map of Southeast Asian Countries and their sub-areas (map to be revised based on revised sub-areas)

Additional parts of the Framework on 3.3.4 **Statistics on Fish Processing** and 3.3.5 **Statistics on Fish Trade** as agreed during the 1st RTC appear as **Annex 20** and **Annex 23**.

B. EXPLANATORY NOTES OF THE FISHERY STATISTICAL BULLETIN OF SOUTHEAST ASIA

1. GENERAL NOTES

1.1 Data Sources

Data and information available from various sources could be used as inputs for the Fishery Statistical Bulletin. These include the data collected through statistical surveys, as well as records from government and semi-governmental organizations. In addition, data and information derived from new statistical techniques or small-scale surveys could also be used to provide inputs to the Fishery Statistical Bulletin.

1.2 Incomplete Data

Although it is desirable that standardized and complete data be supplied for the Fishery Statistical Bulletin; data that may not be entirely compatible with the coverage, definition and classification but could be useful should also be reported by the countries, provided that the extent of incompleteness is indicated as a footnote.

1.3 Time Reference

The reference period unit normally used in fishery statistics that will be compiled annually is the calendar year, the period between 1 January and 31 December of the reporting year. In cases where a country is unable to supply the statistics of the reporting year by the timeline as indicated, the latest data available may be given, provided that the year to which the data belongs is indicated in the space provided.

1.4 Unit of Measurement

Unit of measurement used in the Bulletin are standardized as follows:

Fishery production statistics in quantity are reported in tonnes, except ornamental fish, and reptiles which are reported in pieces or numbers.

Fishery production statistics in value are reported in USD 1,000. ³

Fish prices are reported in USD/kg

1.5 Standard Symbols and Abbreviations

The following standard symbols and abbreviations are used throughout the tables in the Fishery Statistical Bulletin:

... = Not available

- Magnitude is zero or not applicable

0 = Magnitude is insignificant, *i.e.* less than half of the measurement

t = tonnes

USD 1,000 = 1,000 dollars in U.S. currency

 $egin{array}{lll} \mbox{No.} & = & \mbox{Number} \ \mbox{Q} & = & \mbox{Quantity} \ \mbox{V} & = & \mbox{Value} \ \end{array}$

In reporting production in value, the amount reported in the national currencies should be converted to USD. Reference on the conversion from local currencies to a common standard should be based on the "International Monetary Fund (IMF)."



CLASSIFICATION OF FIAHING AREAS

The fishing areas of the Southeast Asian region, established for fishery statistical purposes, consist of inland and marine fishing areas, which is consistent with the definition and classification of capture fisheries. These are standardized in accordance with the FAO Major Fishing Areas, the boundaries of which were determined in consultation with international fishery agencies taking into account various considerations, including:

the boundary of national regions and the natural divisions of oceans and seas;

the boundaries of adjacent statistical fisheries bodies already established in intergovernmental conventions and treaties:

existing national practices;

national boundaries;

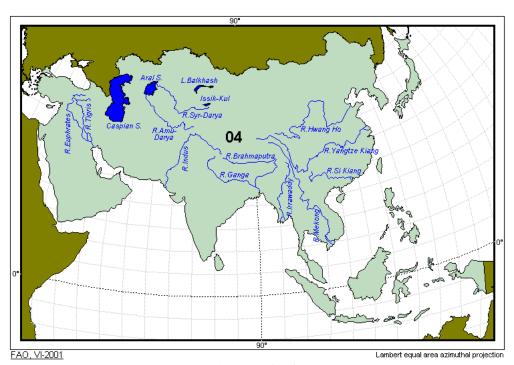
the longitude and latitude grid system;

the distribution of the aquatic fauna; and

the distribution of the resources and the environmental conditions within an area.

1. Inland Fishing Areas

All inland waters of the Southeast Asian countries are identified under Area 04 (Asia, Inland Water). There is no sub-area for Asia (Fishing Area 04) that is recognized for the collection of catch and effort data for the Southeast Asian region. The data presented by Lao PDR, which is the sole landlocked country in the region, are therefore reported under Area 04 only.



Area 04, Asia-Inland Waters

2. Marine Fishing Areas (to be revised based on updated sub-areas)

The marine fishing areas of the Southeast Asian countries are identified under Area 57 (Indian Oceans, Eastern), Area 71 (Pacific, Western Central) and Area 61 (Pacific, Northwest). Countries and their sub-areas to be used in marine fishery statistics are as follows:

	Countries	Sub-areas (adopted in 2008)	FAO Marine	SEAFDEC
		_	Fishing Area	Sub-areas
k) Bru	nei Darussalam		71	71i
			71	71b
1) Can	nbodia		57,71	

m)	Indonesia	West Sumatra	57	57e
		South Java	57	57e
		Malacca Strait	57,71	57d, 71k
		East Sumatra	71	71k
		North Java	71	71k
		Bali-Nusa Tenggara	57	57f
		South-west Kalimantan	71	71k
		East Kalimantan	71	71k
		South Sulawesi	71	71k
		North Sulawesi	71	71k
		Maluku-Papua	71	71k
n)	Malaysia		57,71	
		West Coast of Peninsular Malaysia	57	57c
		East Coast of Peninsular Malaysia	71	71e
		Sabah	71	71f
		Sarawak	71	71g
o)	Myanmar		57	57a
p)	Philippines	Luzon	71	71j
		Visayas	71	71j
		Mindanao	71	71j
q)	Singapore		71	71h
r)	Thailand	Gulf of Thailand	71	71a
		Indian Ocean	57	57b
s)	Timor Leste		57	57g
t)	Viet Nam	North Vietnam	61	61a
		Central Vietnam	61	61b
		Southeast Vietnam	71	71c
		Southeast Vietnam	71	71d

Area 57 (Indian Ocean, Eastern)

Under fishing area 57, marine fishery statistics such as production, species, fishing gear, fishing vessel, fishing units, etc. will be collected and reported within the Exclusive Economic Zone⁴ (EEZ) of each country. To facilitate the reporting of the fishery statistics by each concerned country, the fishing area 57 in the Southeast Asian region can be divided into 6 sub-areas, which correspond to the existing EEZs of Myanmar, Thailand, Malaysia and Indonesia. The sub-areas under area 57 are as follows:

Sub-area 57 a: Marine fishing area of Myanmar

Sub-area 57 b: Marine fishing area of Thailand (Indian Ocean)

Sub-area 57 c: Marine fishing area of Malaysia (West Coast of Peninsular Malaysia)

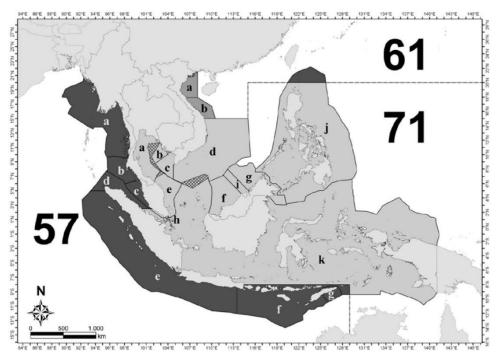
Sub-area 57 d: Marine fishing area of Indonesia (Malacca Strait)

Sub-area 57 e: Marine fishing area of Indonesia (West Sumatra and South Java)

Sub-area 57 f: Marine fishing area of Indonesia (Bali-Nusa Tenggara)

⁴ Exclusive Economic Zone (EEZ) is; (1) a zone under national jurisdiction (up to 200-nautical miles wide) declared in line with the provisions of the 1982 United Nations Convention on the Law of the Sea, within which the coastal State has the right to explore and exploit, and the responsibility to conserve and manage the living and non-living resources; and (2) the area adjacent to a coastal State which encompasses all waters between (a) the seaward boundary of that State, (b) a line on which each point is 200 nautical miles (370.40 km) from the baseline of which the territorial sea of the coastal State is measured (except when other international boundaries need to be accommodated), and (c) the maritime boundaries agreed between that State and the neighboring states





Fishing areas 57, 71 and 67, with the respective Sub-areas

Boundaries between Areas 57 and 71

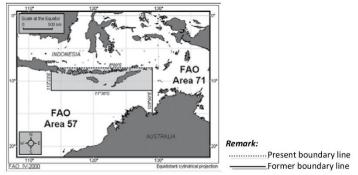
At the Strait of Malacca, the areas bounded by a line commencing from East Sumatra and across the strait at 2°30′N latitude to meet the West Coast of Peninsular Malaysia.

At the marine waters between Sumatra and Java, the areas bounded by a line commencing on the coast of Sumatra at the boundary between the District of Lampung Utara and the District of Lampung Selatan at 5°31′S latitude, 104°33′E longitude. The boundary is running along a rhomb line between Cape Tjuku Redak on the mainland of Sumatra and Cape Batu Kebucung on the Island of Tebuan to the position 6°15'S latitude, 105°04'E longitude; then along a rhomb line between Cape Parat on the Island of Panaitan and the southeastern tip of the Island of Rakarta to the western coast of Java at the boundary between the District of Lebak and the District of Serang at 6°23'S latitude, 105°49'E longitude.

At the marine waters of Java and Bali-Nusa Tenggara, the areas bounded by a line commencing from 8°00'S latitude starting from the coast of South Java at Surabaya and running east to meet at 129°00'E longitude; thence running due south until meeting Northern coast of Australia. The area under the line is recognized as the fishing area 57 whereas those above the line are accepted as part of fishing area 71.



Boundary line for the Areas 57 and 71 at the marine waters between Sumatra and Java



Boundary line for the Area 57 and 71 at the marine waters of South Java and Bali-Nusa Tenggara

Area 71 (Pacific, Western Central)

Under fishing area 71, marine fishery statistics such as production, species, fishing gear, fishing vessel, fishing units, etc. will be collected and reported within the Exclusive Economic Zone (EEZ) of each country. There are 8 Southeast Asian countries identified under fishing area 71 covering Brunei Darussalam, Cambodia, Indonesia, Malaysia, Philippines, Singapore, Thailand, and Viet Nam. To facilitate reporting of the fishery statistics by each concerned country, the fishing area can be divided into 11 sub-areas corresponding to the existing EEZ of these countries. The sub-areas under area 71 are as follows.

Sub-area 71 a: Marine fishing area of Thailand (Gulf of Thailand)

Sub-area 71 b: Marine fishing area of Cambodia

Sub-area 71 c: Marine fishing area of Vietnam (Southwest Viet Nam)

Sub-area 71 d: Marine fishing area of Vietnam (Southeast Viet Nam)

Sub-area 71 e: Marine fishing area of Malaysia (East Coast of Peninsular Malaysia)

Sub-area 71 f: Marine fishing area of Malaysia (Sabah)

Sub-area 71 g: Marine fishing area of Malaysia (Sarawak)

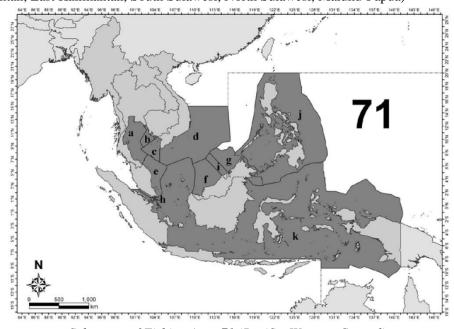
Sub-area 71 h: Marine fishing area of Singapore

Sub-area 71 i: Marine fishing area of Brunei Darussalam

Sub-area 71 j: Marine fishing area of the Philippines (Luzon, Visayas, Mindanao)

Sub-area 71 k: Marine fishing area of Indonesia (East Sumatra, North Java, Bali-Nusa Tenggara, South-

West Kalimantan, East Kalimantan, South Sulawesi, North Sulawesi, Maluku-Papua)



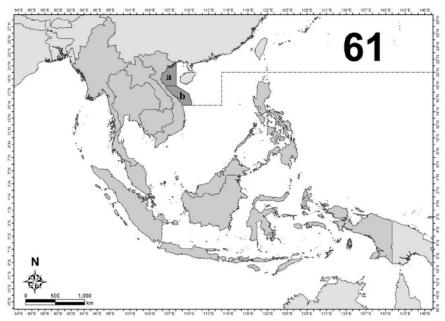
Sub-areas of Fishing Area 71 (Pacific, Western Central)



Area 61 (Pacific, Northwest)

Under fishing area 61, the marine fishery statistics such as production, species, fishing gear, fishing vessel, fishing units, etc. will be collected and reported within the Exclusive Economic Zone (EEZ) of each concerned country, although here, there is only one country identified under fishing area 61, which is Viet Nam. The fishing area 61 can be divided into 2 sub-areas as follows:

Sub-area 61 a: Marine fishing area of Viet Nam (North Viet Nam) Sub-area 61 b: Marine fishing area of Viet Nam (Central Viet Nam)



Sub-areas of the Fishing Area 61 (Pacific, Northwest)

Annex 18

REGIONAL COMPILATION OF FISH PROCESSING STATISTICS

Before, the "Fish Processing Statistics" were compiled by SEAFDEC for the "Fishery Statistical Bulletin for the South China Sea Area" (until 2007). However, after the adoption of the new "Regional Framework for Fishery Statistics of Southeast Asia" in 2008, the statistics on fish processing were no longer included and compiled for the "Fishery Statistical Bulletin of Southeast Asia" (2008 and onwards). Nevertheless, considering the importance of the data on fish processing as these could provide the scenario on how the catch is utilized through different kinds of processing, SEAFDEC proposed that the statistics on fish processing should be included in the future compilation of the Fishery Statistical Bulletin of Southeast Asia. Appropriate classification and definitions as well as the data items are, however, subject for discussion at the RTC.

In this paper, it is proposed that reporting of fish processing statistics would be based on the SEAFDEC standard classification of Fishery Products applied by SEAFDEC for compiling the "Fish Processing Statistics" in the "Fishery Statistical Bulletin for the South China Sea Area." Such standard was originally amended at the Sixth Regional Workshop on Fishery Statistics in 1986 and the Regional Workshop on Fishery Information and Statistics in Asia in 1994, when the classification of Fishery Products on Fish Processing was revised again to take into consideration the recent developments of fishery products in the region.

I. PROPOSED ADDENDUM TO THE "REGIONAL FRAMEWORK"

(Adapted from the "Explanatory Notes" of the Fishery Statistical Bulletin for the South China Sea Area)

3.3.4 Statistics on Fish Processing

a. Coverage and Classification

Fish processing statistics cover the processing establishments and their productions, of all aquatic animals and plants produced in freshwater, brackishwater, and marine water, using raw materials from domestic or imported products.

The statistics on processing establishments and productions should include companies, cooperatives households, etc., which preserve and process aquatic animals, regardless of the size of the operation. However, a household, which processes exclusively for own-consumption is excluded, and only household processing to sell the products are included.

The statistics classification on fish processing should be based on the following eleven groups of commodities:

	Type of Commodities						
	Commodities						
1.	Frozen	Frozen products: frozen, round or dresses, fish fillets, cuttles, etc.					
2.	Canned	Canned products: processed and sealed hermetically in can containers					
3.	Dried	Dried products: commonly described as salted dried products, e.g. dried					
		fish/shrimp/squid, etc.					
4.	Smoked	Smoked products: smoked fish, etc.					
5.	Boiled	Boiled products: processed either by cooking in boiling water or in steam					
6.	Fermented	Fermented products: fermented fish/squid, fish/shrimp paste, fish sauce, etc.					
7.	Cured	Cured products: processed by picking or salting without drying, e.g. cured fish					
8.	Comminuted	Comminuted products:					
		1) Frozen surimi					
		2) Other comminuted products: fish jelly products, fish ball, fish cake, fish/prawn					
		sausages and burger, etc.					



Group of	Type of Commodities			
Commodities				
9. Reduced	Fish oils: edible and inedible oils; fish meals and fertilizers			
10. Powdered/flaked	Powdered products: fish floss, prawn dust, granulated or flaked products			
11. Others	Other fish products: include crackers made from prawn, squid or fish, barbecued fish			
	(satay), prepared cuttlefish and seaweed, and products not described above			

b. Fish Processing Establishments and Production

b.1 Unit of Measurement

1) Number of processing establishments

The data on processing establishments is expressed in number. The number of establishments is generally classified by the group of commodities. Therefore, for a processing establishment which processes more than two groups of commodities, the establishment is counted by the number of each group of commodities. The total number of establishments is obtained as results of an accumulation of the number counted for each group of commodities. This means that the total number do not always show the actual number of establishments.

2) Production of processed products

The production of processed products is expressed in net weight in tonnes. The production is generally recorded by summing up the total production from all processing establishments, classified by the group of commodities.

b.2 Statistics on Fish Processing Establishments and Production

1) Number of processing establishments

The data on processing establishments are expressed in number, and broken down by groups of commodities.

2) Production of processed products

The production of processed products are expressed in tonnes, and broken down by groups of commodities.

II. REPORTING OF STATISTICS ON FISH PROCESSING

(Based on the Fishery Statistical Bulletin for the South China Sea Area)

Number of fish processing establishments and production

Country	Year	Frozen		Canned		Dried		Smoked	
		No. of	Production						
		Establishments	(t)	Establishments	(t)	Establishments	(t)	Establishments	(t)

Cont'd

Country	Year	Boiled	i	Ferme		Fermented		Cured	
		No. of	Production	Fish sa	uce	Past	te	No. of	Production
		Establishments	(t)	No. of	Production	No. of	Production	Establishments	(t)
				Establishments	(t)	Establishments	(t)		

Cont'd

Country	Year	Comminuted			Reduce	ed	Powdered/	flaked	
		Frozen su	ırimi	i Other comminuted products					
		No. of	Production	No. of	Production	No. of	Production	No. of	Production
		Establishments	(t)	Establishments	(t)	Establishments	(t)	Establishments	(t)
									l
									1
									ł
	1	1			1				

Cont'd

Country	Year	Others	
		No. of	Production
		Establishments	(t)

REQUIRED CONSIDERATION BY THE RTC:

- To consider and provide comments on proposed addendum to the Regional Framework
- To consider appropriate classification and definitions on Group of Commodities for fish processing
- To consider the proposed Reporting of Statistics on Fish Processing, *e.g.*:
 - o whether it would be necessary (or more appropriate) to have a table that separates the number of establishments and production?
- To note that SEAFDEC will further develop new sets of questionnaire on fish processing to request additional data from AMSs in the future

Annex 19

AVAILABILITY OF DATA ON NUMBER OF FISH PROCESSING ESTABLISHMENTS BY COMMODITY AND PRODUCTION BY COMMODITIES

		Production by commodities (tonnes)
	establishments by commodity	
Brunei Darussalam	YES	YES
Cambodia	YES	YES
Indonesia	YES	YES
Lao PDR	YES	YES
Malaysia	YES (only registered with DOF)	NO
Myanmar	YES	YES
Philippines	NO	NO
Singapore	YES (only one figure as others)	NO
Thailand	YES (only for marine fish)	NO
Viet Nam	YES (only one figure as others)	NO

List of Fishery Commodities for Fish Processing Statistics

Commodity	BR	KH	ID	LA	MY	MM	PH	SG	TH	VN
Smoked		YES	YES	YES	YES		NO	NO	YES	NO
Frozen	YES	YES	YES	YES	YES	YES			YES*	
Canned			YES						YES	
Dried		YES	YES	YES	YES	YES			YES	
Extraction			YES							
Fermented (including fish sauce, Budu sauce)	YES	YES	YES	YES	YES				YES	
Chilled		YES	YES		YES	YES	1			
Salted	YES (salted & dried	YES	YES	YES	YES	YES			YES	
Boiled			YES							
Minced			YES	YES	YES	YES				
Surimi (e.g. fish ball, fish cake, crab stick)	YES	YES	YES	YES	YES	YES				
Cracker	YES				YES				YES	
Fish meal	YES				YES	YES			YES	
Fresh microalgae	YES									
Others			YES					YES		
(if any, please add)										

^{*} Thailand: frozen include chilled

Annex 20

REGIONAL COMPILATION OF FISH PROCESSING STATISTICS

(as agreed during the 1st RTC in 2021)

I. ADDENDUM TO THE "REGIONAL FRAMEWORK"

3.3.4 Statistics on Fish Processing

a. Coverage and Classification

Fish processing statistics cover the processing establishments and their productions, of all aquatic animals and plants produced in freshwater, brackishwater, and marine water, using raw materials from domestic or imported products.

The statistics on processing establishments and productions should include companies, cooperatives households, etc., which preserve and process aquatic animals, regardless of the size of the operation. However, a household that processes products exclusively for own-consumption is excluded, while only those households that process products for sale are included.

The statistics classification on fish processing should be based on fifteen (15) commodities as follows:

- 1. Frozen
- 2. Chilled
- 3. Dried
- 4. Salted
- 5. Smoked
- 6. Boiled
- 7. Canned
- 8. Fermented (including fish sauce)
- 9. Minced
- 10. Surimi (e.g. fish ball, fish cake, crab stick)
- 11. Cracker
- 12. Extraction
- 13. Fish meal
- 14. Fresh microalgae
- 15. Others

b. Fish Processing Establishments and Production

b.1 Unit of Measurement

1) Number of processing establishments

The data on processing establishments is expressed in number. The number of establishments is generally classified by commodities. Therefore, for a processing establishment which processes more than one commodity, the establishment is counted by the number of each commodity produced. The total number of establishments is obtained as results of an accumulation of the number counted for each commodity. This means that the total number does not necessarily reflect the actual number of establishments.

2) Production of processed products

The production of processed products is expressed in net weight of final products in tonnes. The production is generally recorded by summing up the total production from all processing establishments, classified by commodities.



b.2 Statistics on Fish Processing Establishments and Production

1) Number of processing establishments

The data on processing establishments is expressed in number, and broken down by commodities.

2) Production of processed products

The production of processed products is expressed in tonnes, and broken down by commodities.

II. REPORTING OF STATISTICS ON FISH PROCESSING

Fish processing establishments and production

Country	Year	Frozen		Chilled	1	Dried		Salted		
		No. of	Production							
		Establishments	(t)	Establishments	(t)	Establishments	(t)	Establishments	(t)	
	+									

Cont'd

Country	Year	Smoke	ed	Boile	d	Canne	d	Fermented		
		No. of Establishments	Production (t)							
_										

Cont'd

Country	Year	Mince	d	Surin	ni	Cracke	er	Extraction		
		No. of Establishments	Production (t)							

Cont'd

Country	Year	Fish meal		Fresh micr	oalgae	Others		
		No. of Production		No. of	Production	No. of	Production	
		Establishments	(t)	Establishments	(t)	Establishments	(t)	

Annex 21

REGIONAL COMPILATION OF FISH TRADE STATISTICS

Before, the "Statistics on Exports and Imports of Fishery Commodities" were compiled by SEAFDEC for the "Fishery Statistical Bulletin for the South China Sea Area" (until 2007). However, after the adoption of the new "Regional Framework for Fishery Statistics of Southeast Asia," such statistics were no longer included and compiled for the "Fishery Statistical Bulletin of Southeast Asia" (2008 and onwards), considering that the statistics on export and import are collected by the respective national Customs Department and not by the fisheries-related agencies of the countries. Nevertheless, since compilation of data on fish export and import is crucial for providing the scenario on intra-regional and international trade of fish and fishery products of the Southeast Asian countries. SEAFDEC proposed that statistics on exports and imports of fishery commodities should be included in the future Fishery Statistical Bulletin of Southeast Asia. Appropriate classification and definitions, as well as the data items are, however, subject for discussion at the RTC.

In this paper, it is proposed that the reporting of statistics on exports and imports of fishery commodities should be based on the FAO International Standard Statistical Classification of Fishery Commodities (ISSCFC) and should also be linked with the Harmonized Commodity Description and Coding System (HS) of the World Customs Organization.

I. PROPOSED ADDENDUM TO THE "REGIONAL FRAMEWORK"

(Adapted from the "Explanatory Notes" of the Fishery Statistical Bulletin for the South China Sea Area)

3.3.5 Statistics on Exports and Imports of Fishery Commodities

a. Coverage and Classification

The statistics cover the quantities and values of annual exports and imports of all fishery commodities ranging from live fish to preserved and processed commodities. In accordance with the internationally recommended practice, export statistics include <u>exports of aquatic animals and plants</u> caught (or collected) by domestic fishing vessels, whether or not processed onboard, landed in foreign ports; while import statistics include <u>imports of aquatic animals and plants</u> caught (or collected) by foreign fishing vessels, whether or not processed onboard, landed in domestic ports.

The statistics should be based on the following twelve commodities:

- 1) Live fish
- 2) Fish, fresh or chilled excluding fillets and other fish meat
- 3) Fish, frozen excluding fish fillets and other fish meat
- 4) Fish fillets and meats, fresh or chilled
- 5) Fish fillets and meat, frozen
- 6) Fish, dried, salted or in brine; smoked fish
- 7) Crustaceans live, fresh, chilled, frozen, salted, in brine or dried, smoked
- 8) Molluscs live, fresh, chilled, frozen, salted, in brine or dried, smoked
- 9) Fish, crustaceans, molluscs and other aquatic invertebrates, prepared or preserved
- 10) Meals, solubles and similar animal feed stuffs, of aquatic animal origin
- 11) Aquatic animals, oils and fats
- 12) Seaweeds and aquatic plants products thereof

The statistics based on the list of fishery commodities for export and import statistics, should be classified further based on [selected items in] the "FAO International Standard Statistical Classification of Fishery Commodities (ISSCFC)" and also linked with the "Harmonized Commodity Description and Coding System (HS)" of the World Customs Organization, attached as **Appendix 1**.



b. Exports of Fishery Commodities

b.1 Unit of Measurement

1) Exports by commodities

Statistics on exports by commodities is expressed in volume (tonnes) and value (US\$ 1,000).

2) Exports of [selected] major commodities by countries of destination

Statistics on exports of [selected] major commodities, by countries of destination [or/and *Alt 2* -- Statistics on exports of countries, by [selected] major commodities and by countries of destination] is expressed in value (USD 1,000).

b.2 Statistics on Exports of Fishery Commodities

1) Exports by commodities

The statistics on exports by commodities is recorded by summing up the total annual exports of fishery commodities, and broken down by commodities based on the ISSCFC and linked with the HS Code.

2) Exports of [selected] major commodities by countries of destination

The statistics on exports of [selected] major commodities by countries of destination [or/and Alt 2 -- Statistics on exports of countries, by [selected] major commodities and by countries of destination] is generally recorded by summing up the annual exports of selected commodities, and broken down by countries of destination

c. Imports of Fishery Commodities

b.1 Unit of Measurement

1) Imports by commodities

Statistics on imports by commodities is expressed in volume (tonnes) and value (USD 1,000).

2) Imports of [selected] major commodities by countries of origin

Statistics on imports of [selected] major commodities by countries of origin [or/and *Alt 2 --* Statistics on imports of countries, by [selected] major commodities and by countries of origin] is expressed in value (USD 1,000).

b.2 Statistics on Imports of Fishery Commodities

1) Imports by commodities

The statistics imports by commodities is recorded by summing up the total annual imports of fishery commodities, and broken down by commodities based on the ISSCFC and linked with the HS Code.

2) Imports of [selected] major commodities by countries of origin

The statistics on imports of [selected] major commodities by countries of origin [or/and *Alt* 2 -- Statistics on imports of countries, by [selected] major commodities and by countries of origin] is generally recorded by summing up the annual imports of selected commodities, and broken down by countries of origin

1.1 Data Source

The export and import statistics are generally obtained from reports on foreign trade statistics compile by respective national Customs Offices. To prevent errors in collection and grouping during the compilation of the statistics on fisheries commodities, concerned staff should take note that such reports on foreign trade statistics cover not only fishery commodities but also all kinds of other commodities, and that the classification system used is based on the Brussels Tariff Nomenclature, which is different from that of the ISSCFC.

II. REPORTING OF STATISTICS ON FISH EXPORTS AND IMPORTS

1) Exports by commodities

1.1 In quantity (tonnes)

Commodity											
			dia	sia	PDR	iia	ıar	ines	ore	p	am
	tal	unei	oqu.	Indonesia	o PL	Malaysia	yanmar	Philippi	пдарол	l'hailan	et N
	Tol	Br	Ca	Ιν	Ľa	Ψ	My	Ph	Sin	Th	Ž.
(List based on agreed commodities											
	-										

1.2 In value (USD 1,000)

Commodity											
			æ					SS.	စ		_
		.e.	odi	esia	PDR	aysia	anmar	pine	100	pu.	[am
	tal	nne	quu	nopu	0 P	alay		dili	ngapo	Fhailand	et N
	То	Br	Ca	Inc	La	Ž	M	Ph	Sin	Th	V.
(List based on agreed commodities											

2) Exports of [selected] ten major commodities by countries of destination (USD 1,000)

Alt 1. (Selecting the ten major commodities should be based on regional perspective, e.g. frozen shrimps, ...)

Country/Areas of	Total					Country o	f Origin				
Destination		Brunei	Cambodia	Indonesia	Lao PDR	Malaysia	Myanmar	Philippines	Singapore	Thailand	Viet
											Nam
Japan										•••	
US											



Alt 2. (Each AMS)

Country/	Total				Ma	jor commodi	ties (max =1	0)		
Areas of		Tuna	Tuna	Tuna can	Catfish	Shrimp	fingerlings			
Destination		fresh	frozen		frozen	frozen				

3) Imports by commodities

3.1 In quantity (tonnes)

Commodity											
			B	æ			_	es	စ		U
		·iə	oodia	onesia	PDR	alaysia	ımar	ippin	gapor	and	Nam
	otal	E E	am	ndor	ao I	Aala	1yan	ΞĘ	Singe	Thailano	'iet
(List based on agreed commodities)	T	<u>M</u>	0	II.	ı	_2	_2	Ы	S	T	>
, , , , , , , , , , , , , , , , , , , ,											

3.2 In value (USD 1,000)

Commodity											
			dia	.e	~	æ	ar	nes	re	-	am
	[a]	nei.	poqu	onesi	PDR	Aalaysia	anms	ippi	gapoı	Fhailand	Z
	Tota	Bru	Can	opuI	Lao	Mal	Μya	Phil	Sing	Tha	Viet
(List based on agreed commodities)											

4) Imports of [selected] ten major commodities by countries of origin (USD 1,000)

Alt 1 (Selecting the ten major commodities should be based on regional perspective)

Country/	Total					Country of D	Destination				
Areas of Origin		Brunei	Cambodi	Indonesi	Lao PDR	Malaysia	Myanma	Philippine	Singapor	Thailan	Viet
			a	a			r	S	e	d	Nam
U.S.											
Japan											
Thailand											

Alt 2 (Each AMS)

Country/Areas of	Total				Ma	jor commodi	ties (max =10	0)		
Origin		Salmon	Salmon	Tuna	Tuna	fingerlin	Fish oils			
		fresh	frozen	fresh	frozen	gs				

REQUIRED CONSIDERATION BY THE RTC:

- To consider and provide comment on proposed addendum to the Regional Framework
- To consider appropriate classification on Group of Commodities for fish trade
- To consider the proposed Reporting of Statistics on Fish Trade, e.g.:
 - Table 2 Alt 1 or/and Alt 2
 - Table 4 Alt 1 or/and Alt 2
- To take note on future questionnaire:
 - For Table 1 and Table 3, SEAFDEC propose to streamline reporting system by requesting FAO to share with SEAFDEC the data submitted from AMSs for "Questionnaire on Export and Import by commodities of FAO" In the Statistics Bulletin, the data would be categorized/summarized by SEAFDEC to follow the agreed "Group of Commodities"
 - o For Table 2 and Table 4 (Alt 1 or/and Alt 2), new sets of questionnaire would be developed by SEAFDEC to request additional data from AMSs in the future.

LIST OF FISHERY COMMODITIES FOR EXPORT STATISTICS (TOP 15 COMMODITIES)

Division	Group	ISSCFC Code	HS Code	Commodities	BR	KH	ID	LA	MY	MM	PH	SG	TH	VN
1. Live fish	11. Ornamental	034.1.1.1.19	0301.19	Ornamental fish nei			YES	NA	YES	YES	YES			YES
(034.1.1)	fish	034.1.1.2.90	0301.99	Fish for culture incl. fingerlings			YES		YES					
	12. Other live	034.1.2.1.20	0301.92	Eels			YES		YES		YES			
	fishes	034.1.2.1.10	0301.93	Carps			YES							
		034.1.2.1.90	0301.99	Others	YES		YES			YES	YES			YES
2. Fish, fresh or chilled	21. Freshwater fishes	034.1.3.1	0302.73	Carps, barbells and other cyprinids			YES	NA	YES				YES	
excluding fillets		034.1.3.2	0302.71	Tilapias and other cichlids			YES		YES				YES	YES
and other fish		034.1.3.9.30	0302.72	Catfishes			YES		YES				YES	YES
meat		034.1.3.9.90	0302.89	Freshwater fishes nei			YES		YES					
(034.1)	22. Diadromous	034.1.4.3	0302.19	Salmons, trouts, smelts	YES		YES							
	fishes	034.1.4.5.10	0302.89	Milkfish			YES							
		034.1.4.5.20	0302.89	Barramundi			YES							
	23. Marine fishes	034.1.5.1	0302.29	Flounders, halibuts, soles			YES		YES					YES
		034.1.5.5	0302.89	Herrings, sardines, anchovies			YES		YES					
		034.1.5.6	0302.89	Tunas, bonitos, billfishes	YES		YES		YES		YES			
		034.1.5.7.69	0302.44	Mackerels nei	YES		YES		YES					
		034.1.5.8	0302.89	Sharks, rays, chimaeras			YES							
		034.1.5.8.90	0302.89	Marine fish <i>nei</i>			YES		YES		YES		YES	
3. Fish, frozen excluding fish	31. Freshwater fishes	034.2.3.1	0303.89	Carps, barbells and other cyprinids			YES	NA						
fillets and other		034.2.3.2	0303.23	Tilapias and other cichlids			YES		YES					YES
fish meat		034.2.3.9.30	0303.24	Catfishes			YES		YES					YES
(034.2)		034.2.3.9.90	0303.89	Freshwater fishes nei	YES		YES		YES					
	32. Diadromous	034.2.4.3	0303.19	Salmon and trouts	YES		YES		YES					
	fishes	034.2.4.5.10	0303.89	Milkfish			YES							
		034.2.4.5.20	0303.89	Barramundi			YES							
	33. Marine fishes	034.2.5.1	0303.89	Flounders, halibuts, soles			YES							
		034.2.5.5	0303.89	Herrings, sardines, anchovies			YES		YES					
		034.2.5.6	0303.89	Tunas, bonitos, billfishes	YES		YES		YES		YES			
		034.2.5.7.69	0303.54	Mackerels nei	YES		YES		YES					
		034.2.5.8	0303.81	Sharks, rays, chimaeras			YES							
		034.2.5.9.90	0303.89	Marine fish nei	YES		YES		YES		YES		YES	
	41. Freshwater	034.3.1.3.1	0304.39	Carps, barbells and other			YES	NA	YES					
	fishes			cyprinids										

Division	Group	ISSCFC Code	HS Code	Commodities	BR	KH	ID	LA	MY	MM	PH	SG	TH	VN
4. Fish fillets		034.3.1.3.2	0304.31	Tilapias and other cichlids			YES		YES					YES
and meats, fresh		034.3.1.3.9.30	0304.32	Catfishes			YES		YES					YES
or chilled		034.3.1.3.9.90	0304.49	Freshwater fishes nei			YES							
(034.3)	42. Diadromous fish	034.1.4.3	0304.49	Salmon, trouts, smelts			YES							
	43. Marine fishes	034.3.1.5.1	0304.43	Flounders, halibuts, soles										
		034.3.1.5.5	0304.49	Herrings, sardines, anchovies			YES							
		034.3.1.5.6	0304.49	Tunas, bonitos, billfishes			YES				YES			
		034.3.1.5.8	0304.49	Sharks, rays, chimaeras			YES							
		034.3.1.5.9.90	0304.49	Marine fish nei			YES				YES			
5. Fish fillets	51. Freshwater	034.4.1.3.2	0304.89	Tilapias and other cichlids			YES	NA						YES
and meat, frozen	fishes	034.4.1.3.9.30	0304.62	Catfishes			YES							YES
(034.4)		034.4.1.3.9.90	0304.89	Freshwater fishes nei			YES						YES	
	52. Diadromous fish	034.4.1.4.3	0304.89	Salmon, trouts, smelts			YES							
	53. Marine fishes	034.4.1.5.1	0304.83	Flounders, halibuts, soles			YES							
		034.4.1.5.5	0304.89	Herrings, sardines, anchovies			YES							
		034.4.1.5.6	0304.89	Tunas, bonitos, billfishes			YES							
		034.4.1.5.7.69	0304.89	Mackerels nei			YES							
		034.4.1.5.8	0304.88	Sharks, rays, chimaeras			YES							
		034.4.1.5.9.90	0304.89	Marine fish nei			YES		YES					
6. Fish, dried, salted or in brine; smoked fish	61. Freshwater fish dried whether or not salted, not smoked	035.02.1.3	0305.59				YES	NA						
(035)	62. Diadromous fish dried whether or not salted, not smoked	035.02.1.4	0305.59				YES							
	63. Marine fishes	035.02.1.5.1	0305.59	Flounders, halibuts, soles			YES							
	dried whether or	035.02.1.5.5	0305.59	Herrings, sardines, anchovies			YES		YES					
	not salted, not	035.02.1.5.6	0305.59	Tunas, bonitos, billfishes			YES							
	smoked	035.02.1.5.7.69	0305.54	Mackerels nei			YES		YES					
		035.02.1.5.8	0305.59	Sharks, rays, chimaeras			YES							
		035.02.1.5.9.90	0305.59	Marine fish nei			YES		YES		YES		YES	
	64. Freshwater fish salted and in brine	035.02.2.3	0305.69				YES							

Division	Group	ISSCFC Code	HS Code	Commodities	BR	KH	ID	LA	MY	MM	PH	SG	TH	VN
	65. Diadromous	035.02.2.4	0305.69				YES							
	fish salted and in													
	brine													
	66. Marine fish	035.02.2.5.1	0305.69	Flounders, halibuts, soles			YES							
	salted and in brine	035.02.2.5.5	0305.69	Herrings, sardines, anchovies			YES							
		035.02.2.5.6	0305.69	Tunas, bonitos, billfishes			YES							
		035.02.2.5.7.69	030569	Mackerels nei			YES				YES			
		035.02.2.5.8	0305.69	Sharks, rays, chimaeras			YES							
		035.02.2.5.9.95	0305.69	Marine fish nei			YES		YES					
	67. Freshwater	035.03.3	0305.49				YES							
	fish, smoked													
	68. Diadromous	035.03.4	0305.49				YES							
	fish, smoked													
	69. Marine fish,	035.03.5.1	0305.49	Flounders, halibuts, soles			YES							
	smoked	035.03.5.5	0305.49	Herrings, sardines, anchovies			YES				YES			
		035.03.5.6	0305.49	Tunas, bonitos, billfishes			YES							
		035.03.5.7.69	0305.49	Mackerels nei			YES							
		035.03.5.8	0305.49	Sharks, rays, chimaeras			YES							
		035.03.5.9.95	0305.49	Marine fish nei			YES				YES			
Crustaceans	71. Crustaceans	036.0.1.3.1.50	0306.36	Freshwater shrimps and			YES	NA						
live, fresh,	live, fresh or			prawns										
chilled, frozen,	chilled	036.0.1.3.2	0306.33	Crabs			YES		YES					
salted, in brine		036.0.1.3.3	0306.31	Lobsters, spiny-rock lobsters,			YES		YES					l
or dried,				etc										ļ
smoked		036.0.1.3.5	0306.36	Shrimps, prawns, etc.			YES		YES				YES	ļ
(036)	72. Crustaceans	036.0.1.4.1.50	0306.17	Freshwater shrimps and			YES		YES					
	frozen			prawns										
		036.0.1.4.2	0306.14	Crabs and crab meat	YES		YES		YES				YES	
		036.0.1.4.3	0306.11	Lobsters, lobster meat			YES		YES					
		036.0.1.4.5	0306.17	Shrimps, prawns, etc.	YES		YES		YES				YES	
	73. Crustaceans,	036.0.1.5	0306.99				YES							
	dried, salted or in													l
	brine, smoked													
8. Molluscs live,	81. Molluscs live,	036.0.2.3.3	0307.11	Oysters			YES	NA	YES					
fresh, chilled,	fresh or chilled	036.0.2.3.4	0307.31	Mussels			YES	ļ		ļ				
frozen, salted, in		036.0.2.3.7.40	0307.42	Cuttlefishes and squids			YES						YES	
brine or dried,		036.0.2.3.9.91	0307.91	Molluscs nei			YES		YES					
smoked	82. Molluscs	036.0.2.4.2.10	0307.83	Abalone			YES		YES					
(036.0.2)	frozen	036.0.2.4.3	0307.12	Oyster			YES		YES					
		036.0.2.4.4	0307.32	Mussels	YES		YES		YES					

Division	Group	ISSCFC Code	HS Code	Commodities	BR	KH	ID	LA	MY	MM	PH	SG	TH	VN
	_	036.0.2.4.7.40	0307.43	Cuttlefishes and squids	YES		YES		YES				YES	
		036.0.2.4.9.91	0307.92	Molluscs nei			YES		YES					
	83. Molluscs,	036.0.2.5.2.10	0307.87	Abalone			YES		YES					
	dried, salted or in	036.0.2.5.3	0307.19	Oysters										
	brine, smoked	036.0.2.5.4	0307.39	Mussels										
		036.0.2.5.7.40	0307.49	Cuttlefishes and squids			YES		YES					
		036.0.2.5.9.91	0307.99	Molluscs nei			YES							
9. Fish, crustaceans,	91. Fish prepared or preserved	037.1.1.6.94	1604.19	Fish not minced, prepare or preserve in airtight containers			YES	NA	YES				YES	
molluscs and other aquatic invertebrates,	-	037.1.1.6.95	1604.19	Fish not minced, prepare or preserve not in airtight containers			YES	NA	YES				YES	
prepared or preserved (037)	92. Crustaceans, mollusks, and other aquatic invertebrates	-	-	Crustacean and mollusc preparations in airtight containers			YES							
	prepared or preserved	037.2.3.9.91	1605.40	Crustacean and mollusc preparations, not in airtight containers					YES					
10. Meals, solubles and similar animal feedingstuffs, of aquatic animal origin (081)		081	2301.20				YES	NA	YES				YES	
11. Aquatic animals, oils and facts (411)		411	1504.10				YES							
12. Seaweeds and aquatic plans products thereof		292.9.1	1212.29		YES		YES							

1st Regional Technical Consultation on Fishery Statistics and Information in Southeast Asia, 21-22 September 2021

List of Fishery Commodities for Import Statistics (top 15 commodities)

Division	Group	ISSCFC Code	HS Code	Commodities	BR	KH	ID	LA	MY	MM	PH	SG	TH	VN
1. Live fish	11. Ornamental	034.1.1.1.19	0301.19	Ornamental fish nei			YES	YES	YES	YES				
(034.1.1)	fish	034.1.1.2.90	0301.99	Fish for culture incl.			YES	YES	YES				YES	
				fingerlings										<u> </u>
	12. Other live	034.1.2.1.20	0301.92	Eels			YES		YES					
	fishes	034.1.2.1.10	0301.93	Carps				YES	YES					<u> </u>
		034.1.2.1.90	0301.99	Others			YES		YES	YES				<u> </u>
2. Fish, fresh or chilled	21. Freshwater fishes	034.1.3.1	0302.73	Carps, barbells and other cyprinids			YES	YES	YES					
excluding fillets		034.1.3.2	0302.71	Tilapias and other cichlids					YES					
and other fish		034.1.3.9.30	0302.72	Catfishes					YES					
meat		034.1.3.9.90	0302.89	Freshwater fishes <i>nei</i>			YES		YES					
(034.1)	22. Diadromous	034.1.4.3	0302.19	Salmons, trouts, smelts	YES			NA	YES					
	fishes	034.1.4.5.10	0302.89	Milkfish	YES		YES		YES					
		034.1.4.5.20	0302.89	Barramundi			YES		YES					
	23. Marine fishes	034.1.5.1	0302.29	Flounders, halibuts, soles			YES	NA	YES					
		034.1.5.5	0302.89	Herrings, sardines, anchovies			YES		YES					
		034.1.5.6	0302.89	Tunas, bonitos, billfishes			YES		YES					
		034.1.5.7.69	0302.44	Mackerels nei	YES		YES		YES					
		034.1.5.8	0302.89	Sharks, rays, chimaeras			YES		YES					
		034.1.5.8.90	0302.89	Marine fish nei	YES		YES		YES				YES	
3. Fish, frozen excluding fish	31. Freshwater fishes	034.2.3.1	0303.89	Carps, barbells and other cyprinids			YES		YES					
fillets and other		034.2.3.2	0303.23	Tilapias and other cichlids					YES					
fish meat		034.2.3.9.30	0303.24	Catfishes	YES		YES		YES					
(034.2)		034.2.3.9.90	0303.89	Freshwater fishes nei	YES		YES		YES					
	32. Diadromous	034.2.4.3	0303.19	Salmon and trouts	YES		YES	YES	YES		YES			
	fishes	034.2.4.5.10	0303.89	Milkfish			YES	YES						
		034.2.4.5.20	0303.89	Barramundi			YES	YES						
	33. Marine fishes	034.2.5.1	0303.89	Flounders, halibuts, soles			YES	YES	YES					
		034.2.5.5	0303.89	Herrings, sardines, anchovies			YES		YES		YES			
		034.2.5.6	0303.89	Tunas, bonitos, billfishes			YES	YES	YES		YES			<u> </u>
		034.2.5.7.69	0303.54	Mackerels nei	YES		YES		YES		YES		YES	<u> </u>
		034.2.5.8	0303.81	Sharks, rays, chimaeras			YES		YES					<u> </u>
		034.2.5.9.90	0303.89	Marine fish nei	YES		YES	YES	YES		YES		YES	
4. Fish fillets and meats, fresh	41. Freshwater fishes	034.3.1.3.1	0304.39	Carps, barbells and other cyprinids			YES	NA	YES					
or chilled		034.3.1.3.2	0304.31	Tilapias and other cichlids					YES					

Division	Group	ISSCFC Code	HS Code	Commodities	BR	KH	ID	LA	MY	MM	PH	SG	TH	VN
(034.3)		034.3.1.3.9.30	0304.32	Catfishes					YES		YES			
		034.3.1.3.9.90	0304.49	Freshwater fishes nei			YES		YES					
	42. Diadromous fish	034.1.4.3	0304.49	Salmon, trouts, smelts			YES	YES	YES		YES			
	43. Marine fishes	034.3.1.5.1	0304.43	Flounders, halibuts, soles				YES	YES					
		034.3.1.5.5	0304.49	Herrings, sardines, anchovies			YES	YES			YES			
		034.3.1.5.6	0304.49	Tunas, bonitos, billfishes			YES	YES			YES			
		034.3.1.5.8	0304.49	Sharks, rays, chimaeras			YES							
		034.3.1.5.9.90	0304.49	Marine fish nei			YES	YES	YES		YES			
5. Fish fillets	51. Freshwater	034.4.1.3.2	0304.89	Tilapias and other cichlids			YES							
and meat, frozen	fishes	034.4.1.3.9.30	0304.62	Catfishes									YES	
(034.4)		034.4.1.3.9.90	0304.89	Freshwater fishes nei			YES		YES					
	52. Diadromous fish	034.4.1.4.3	0304.89	Salmon, trouts, smelts			YES							
	53. Marine fishes	034.4.1.5.1	0304.83	Flounders, halibuts, soles			YES	YES	YES					
		034.4.1.5.5	0304.89	Herrings, sardines, anchovies			YES	YES						
		034.4.1.5.6	0304.89	Tunas, bonitos, billfishes			YES	YES						
		034.4.1.5.7.69	0304.89	Mackerels nei			YES	YES						
		034.4.1.5.8	0304.88	Sharks, rays, chimaeras										
		034.4.1.5.9.90	0304.89	Marine fish nei			YES	YES						
6. Fish, dried, salted or in brine; smoked fish	61. Freshwater fish dried whether or not salted, not smoked	035.02.1.3	0305.59				YES							
(035)	62. Diadromous fish dried whether or not salted, not smoked	035.02.1.4	0305.59				YES							
	63. Marine fishes	035.02.1.5.1	0305.59	Flounders, halibuts, soles			YES	YES						
	dried whether or	035.02.1.5.5	0305.59	Herrings, sardines, anchovies			YES	YES						
	not salted, not	035.02.1.5.6	0305.59	Tunas, bonitos, billfishes			YES	YES						
	smoked	035.02.1.5.7.69	0305.54	Mackerels nei				YES						
		035.02.1.5.8	0305.59	Sharks, rays, chimaeras			YES							
		035.02.1.5.9.90	0305.59	Marine fish nei			YES	YES	YES					
	64. Freshwater fish salted and in brine	035.02.2.3	0305.69											
	65. Diadromous fish salted and in brine	035.02.2.4	0305.69											

Division	Group	ISSCFC Code	HS Code	Commodities	BR	KH	ID	LA	MY	MM	PH	SG	TH	VN
	66. Marine fish	035.02.2.5.1	0305.69	Flounders, halibuts, soles										
	salted and in brine	035.02.2.5.5	0305.69	Herrings, sardines, anchovies										
		035.02.2.5.6	0305.69	Tunas, bonitos, billfishes				YES						
		035.02.2.5.7.69	030569	Mackerels nei										
		035.02.2.5.8	0305.69	Sharks, rays, chimaeras										
		035.02.2.5.9.95	0305.69	Marine fish <i>nei</i>					YES					
	67. Freshwater	035.03.3	0305.49				YES							
	fish, smoked													
	68. Diadromous fish, smoked	035.03.4	0305.49				YES							
	69. Marine fish,	035.03.5.1	0305.49	Flounders, halibuts, soles			YES							
	smoked	035.03.5.5	0305.49	Herrings, sardines, anchovies			YES							
		035.03.5.6	0305.49	Tunas, bonitos, billfishes			YES	YES						
		035.03.5.7.69	0305.49	Mackerels nei			YES							
		035.03.5.8	0305.49	Sharks, rays, chimaeras			YES							
		035.03.5.9.95	0305.49	Marine fish nei			YES		YES					
7. Crustaceans live, fresh,	71. Crustaceans live, fresh or	036.0.1.3.1.50	0306.36	Freshwater shrimps and prawns	YES		YES		YES					
chilled, frozen,	chilled	036.0.1.3.2	0306.33	Crabs	YES		YES	YES	YES				YES	
salted, in brine or dried,		036.0.1.3.3	0306.31	Lobsters, spiny-rock lobsters, etc				YES						
smoked		036.0.1.3.5	0306.36	Shrimps, prawns, etc.	YES		YES	YES	YES				YES	
(036)	72. Crustaceans frozen	036.0.1.4.1.50	0306.17	Freshwater shrimps and prawns			YES	YES	YES					
		036.0.1.4.2	0306.14	Crabs and crab meat			YES	YES	YES				YES	
		036.0.1.4.3	0306.11	Lobsters, lobster meat				YES	YES					
		036.0.1.4.5	0306.17	Shrimps, prawns, etc.	YES		YES	YES	YES				YES	
	73. Crustaceans, dried, salted or in brine, smoked	036.0.1.5	0306.99				YES		YES					
8. Molluscs live,	81. Molluscs live,	036.0.2.3.3	0307.11	Oysters			YES	YES	YES					
fresh, chilled,	fresh or chilled	036.0.2.3.4	0307.31	Mussels				YES	YES					
frozen, salted, in		036.0.2.3.7.40	0307.42	Cuttlefishes and squids	YES		YES	YES	YES				YES	
brine or dried,		036.0.2.3.9.91	0307.91	Molluscs nei			YES	YES	YES					
smoked	82. Molluscs	036.0.2.4.2.10	0307.83	Abalone			YES	NA	YES					
(036.0.2)	frozen	036.0.2.4.3	0307.12	Oyster			YES	YES	YES					
		036.0.2.4.4	0307.32	Mussels			YES	YES	YES				YES	
		036.0.2.4.7.40	0307.43	Cuttlefishes and squids	YES		YES	YES	YES				YES	
		036.0.2.4.9.91	0307.92	Molluscs nei			YES	YES	YES				YES	
		036.0.2.5.2.10	0307.87	Abalone				NA	YES					1



Annex 23

REGIONAL COMPILATION OF FISH TRADE STATISTICS

(As agreed at the 1st RTC in 2021)

I. ADDENDUM TO THE "REGIONAL FRAMEWORK"

3.3.5 Statistics on Exports and Imports of Fishery Commodities

a. Coverage and Classification

The statistics cover the quantities and values of annual exports and imports of all fishery commodities ranging from live fish to preserved and processed commodities. In accordance with the internationally recommended practice, export statistics include exports of aquatic animals and plants caught (or collected) by domestic fishing vessels, whether or not processed onboard, landed in foreign ports; while import statistics include imports of aquatic animals and plants caught (or collected) by foreign fishing vessels, whether or not processed onboard, landed in domestic ports.

The statistics classification of fish trade should be based on twelve (12) Divisions of the "FAO International Standard Statistical Classification of Fishery Commodities (ISSCFC)" as follows:

- 1) Live fish
- 2) Fish, fresh or chilled excluding fillets and other fish meat
- 3) Fish, frozen excluding fish fillets and other fish meat
- 4) Fish fillets and meats, fresh or chilled
- 5) Fish fillets and meat, frozen
- 6) Fish, dried, salted or in brine; smoked fish
- 7) Crustaceans live, fresh, chilled, frozen, salted, in brine or dried, smoked
- 8) Molluscs live, fresh, chilled, frozen, salted, in brine or dried, smoked
- 9) Fish, crustaceans, molluscs and other aquatic invertebrates, prepared or preserved
- 10) Meals, solubles and similar animal feed stuffs, of aquatic animal origin
- 11) Aquatic animals, oils and fats
- 12) Seaweeds and aquatic plants products thereof

The statistics based on the "Divisions" should be classified further based on their respective "Groups" with reference to the "Harmonized Commodity Description and Coding System (HS)" of the World Customs Organization, attached as **Appendix 1**.

b. Exports of Fishery Commodities

b.1 Unit of Measurement

1) Exports by commodities

Statistics on exports by commodities is expressed in volume (tonnes) and value (USD 1,000).

2) Exports to major countries of destination and by major commodities (USD 1,000)

Statistics on exports to major countries of destination and by major commodities is expressed in value (USD 1,000).

b.2 Statistics on Exports of Fishery Commodities

1) Exports by commodities

The statistics on exports by commodities (at Division and Group levels based on the ISSCFC) is recorded by summing up the total annual exports of each fishery commodity.



2) Exports to major countries of destination and by major commodities (USD 1,000)

Statistics on exports to major countries of destination and by major commodities is generally recorded by summing up the value of annual exports to major countries of destination (maximum 20 countries), and is then broken down by major commodities (maximum 10 commodities). The total export of each major commodity is also recorded.

In reporting the statistics on exports by major commodities, each country can choose the appropriate commodities or commodity groups, e.g. based on 6-digit HS code, or others as applicable and appropriate.

c. Imports of Fishery Commodities

b.1 Unit of Measurement

1) Imports by commodities

Statistics on imports by commodities is expressed in volume (tonnes) and value (USD 1,000).

2) Imports from major countries of origin and by major commodities (USD 1,000)

Statistics on imports from major countries of origin and by major commodities is expressed in value (USD 1,000).

b.2 Statistics on Imports of Fishery Commodities

1) Imports by commodities

The statistics on imports by commodities (at Division and Group levels based on the ISSCFC) is recorded by summing up the total annual imports of each fishery commodity.

2) Imports from major countries of origin and by major commodities (USD 1,000)

Statistics on imports from major countries of origin and by major commodities is generally recorded by summing up the value of annual imports from major countries of origin (maximum 20 countries), and is then broken down by major commodities (maximum 10 commodities). The total import of each major commodity is also recorded.

In reporting the statistics on imports by major commodities, each country can choose the appropriate commodities or commodity groups, *e.g.* based on 6-digit HS code, or others as applicable and appropriate.

1.1 Data Source

The export and import statistics are generally obtained from reports on foreign trade statistics compiled by respective national Customs Offices. To prevent errors in the collection and grouping during the compilation of the statistics on fishery commodities, concerned staff should take note that the reports on foreign trade statistics cover not only the fishery commodities but also all kinds of other commodities, and that the classification system used is based on the Brussels Tariff Nomenclature, which is different from that of the ISSCFC.

II. REPORTING OF STATISTICS ON FISH EXPORTS AND IMPORTS

1) Exports by commodities

1.1 In quantity (tonnes)

Division	Group											
				<u>12</u> .	æ	~	-	ar	nes	9		g
		_	ē.	ambodia	nesi	PDR	ıysi	anma	ppir	арог	land	Nam
		Fotal	Brunei	Cam	opuj	ao	Malaysia	Mya	Shili	Singapore	Fhailand	Viet
(List based on Division and										<u> </u>		
Group in the ISSCFC)												

1.2 In value (USD 1,000)

Division	Group			dia	iia	ж -	ia	ar	ines	ıre	p	m
		Total	Brunei	Cambo	Indonesi	Lao PDR	Malaysia	Myanmar	Philippines	Singapor	Thailand	Viet Nam
(List based on Division and Group in the ISSCFC)												
												_

2) Exports to major countries of destination and by major commodities (USD 1,000) (One table for each AMS)

Country/	Total Export to Country/	Major commodities (max =10)									
Area of to Country/ Destination (max Area of Destination											
Total											

3) Imports by commodities

3.1 In quantity (tonnes)

Division	Group											
									so.			
				odia	sia	PDR	sia	anmar	ine	ore	pu	Nam
		Б	ınei	mbc	one	PI o	alaysia	ann	Philipp	gap	Fhailand	
		Tot	Bru	Сал	Ind	Lac	Ma	My	Phi	Sin	Тћг	Viet
(List based on Division and												
Group in the ISSCFC)												



3.2 In value (USD 1,000)

Division	Group											
		Total	Brunei	Cambodia	Indonesia	Lao PDR	Malaysia	Myanmar	Philippines	Singapore	Thailand	Viet Nam
(List based on Division and Group in the ISSCFC)												·

4) Imports from major countries of origin and by major commodities (USD 1,000) (One table of each AMS)

Country/	Total	Major commodities (max =10)								
Country/ Area of Origin (max = 20)	Imports									
(max = 20)	from									
	Country/									
	Area of									
	Origin									
Total										

Appendix 1 of Annex 23

List of Fishery Commodities for Export and Import Statistics

Division	Group	ISSCFC Code	HS Code	Commodities
1. Live fish	11. Ornamental fish	034.1.1.1.19	0301.19	Ornamental fish <i>nei</i>
(034.1.1)		034.1.1.2.90	0301.99	Fish for culture incl. fingerlings
	12. Other live fishes	034.1.2.1.20	0301.92	Eels
		034.1.2.1.10	0301.93	Carps
		034.1.2.1.90	0301.99	Others
2. Fish, fresh or	21. Freshwater	034.1.3.1	0302.73	Carps, barbells and other cyprinids
chilled excluding	fishes	034.1.3.2	0302.71	Tilapias and other cichlids
fillets and other fish		034.1.3.9.30	0302.72	Catfishes
meat		034.1.3.9.90	0302.89	Freshwater fishes nei
(034.1)	22. Diadromous	034.1.4.3	0302.19	Salmons, trouts, smelts
	fishes	034.1.4.5.10	0302.89	Milkfish
		034.1.4.5.20	0302.89	Barramundi
	23. Marine fishes	034.1.5.1	0302.29	Flounders, halibuts, soles
		034.1.5.5	0302.89	Herrings, sardines, anchovies
		034.1.5.6	0302.89	Tunas, bonitos, billfishes
		034.1.5.7.69	0302.44	Mackerels nei
		034.1.5.8	0302.89	Sharks, rays, chimaeras
		034.1.5.8.90	0302.89	Marine fish <i>nei</i>
3. Fish, frozen	31. Freshwater	034.2.3.1	0303.89	Carps, barbells and other cyprinids
excluding fish	fishes	034.2.3.2	0303.23	Tilapias and other cichlids
fillets and other fish		034.2.3.9.30	0303.24	Catfishes
meat		034.2.3.9.90	0303.89	Freshwater fishes nei
(034.2)	32. Diadromous	034.2.4.3	0303.19	Salmon and trouts
	fishes	034.2.4.5.10	0303.89	Milkfish
		034.2.4.5.20	0303.89	Barramundi
	33. Marine fishes	034.2.5.1	0303.89	Flounders, halibuts, soles
		034.2.5.5	0303.89	Herrings, sardines, anchovies
		034.2.5.6	0303.89	Tunas, bonitos, billfishes
		034.2.5.7.69	0303.54	Mackerels nei
		034.2.5.8	0303.81	Sharks, rays, chimaeras
		034.2.5.9.90	0303.89	Marine fish <i>nei</i>
4. Fish fillets and	41. Freshwater	034.3.1.3.1	0304.39	Carps, barbells and other cyprinids
meats, fresh or	fishes	034.3.1.3.2	0304.31	Tilapias and other cichlids
chilled		034.3.1.3.9.30	0304.32	Catfishes
(034.3)		034.3.1.3.9.90	0304.49	Freshwater fishes <i>nei</i>
	42. Diadromous	034.1.4.3	0304.49	Salmon, trouts, smelts
	fish 43. Marine fishes	034.3.1.5.1	0304.43	Flounders, halibuts, soles
	15. Ividine fishes	034.3.1.5.5	0304.49	Herrings, sardines, anchovies
		034.3.1.5.6	0304.49	Tunas, bonitos, billfishes
		034.3.1.5.8	0304.49	Sharks, rays, chimaeras
		034.3.1.5.9.90	0304.49	Marine fish <i>nei</i>
5. Fish fillets and	51. Freshwater	034.4.1.3.2	0304.49	Tilapias and other cichlids
meat, frozen	fishes	034.4.1.3.9.30	0304.62	Catfishes
(034.4)	nones	034.4.1.3.9.90	0304.89	Freshwater fishes <i>nei</i>
	52. Diadromous fish	034.4.1.4.3	0304.89	Salmon, trouts, smelts
	53. Marine fishes	034.4.1.5.1	0304.83	Flounders, halibuts, soles
	55. Iviainic fishes	034.4.1.5.5	0304.89	Herrings, sardines, anchovies
		034.4.1.5.6	0304.89	Tunas, bonitos, billfishes
		034.4.1.5.7.69	0304.89	Mackerels <i>nei</i>
		034.4.1.5.8	0304.89	Sharks, rays, chimaeras
		034.4.1.5.9.90	0304.89	Marine fish <i>nei</i>
	I	UJT.T.1.J.7.7U	0504.07	17101111C 11511 /IEI



Division	Group	ISSCFC Code	HS Code	Commodities
6. Fish, dried,	61. Freshwater fish	035.02.1.3	0305.59	
salted or in brine;	dried whether or	0001021110	0000105	
smoked fish	not salted, not			
(035)	smoked			
	62. Diadromous	035.02.1.4	0305.59	
	fish dried whether			
	or not salted, not			
	smoked			
	63. Marine fishes	035.02.1.5.1	0305.59	Flounders, halibuts, soles
	dried whether or	035.02.1.5.5	0305.59	Herrings, sardines, anchovies
	not salted, not	035.02.1.5.6	0305.59	Tunas, bonitos, billfishes
	smoked	035.02.1.5.7.69	0305.54	Mackerels nei
		035.02.1.5.8	0305.59	Sharks, rays, chimaeras
		035.02.1.5.9.90	0305.59	Marine fish nei
	64. Freshwater fish salted and in brine	035.02.2.3	0305.69	
	65. Diadromous	035.02.2.4	0305.69	
	fish salted and in brine			
	66. Marine fish	035.02.2.5.1	0305.69	Flounders, halibuts, soles
	salted and in brine	035.02.2.5.5	0305.69	Herrings, sardines, anchovies
		035.02.2.5.6	0305.69	Tunas, bonitos, billfishes
		035.02.2.5.7.69	030569	Mackerels nei
		035.02.2.5.8	0305.69	Sharks, rays, chimaeras
		035.02.2.5.9.95	0305.69	Marine fish <i>nei</i>
	67. Freshwater fish, smoked	035.03.3	0305.49	
	68. Diadromous fish, smoked	035.03.4	0305.49	
	69. Marine fish,	035.03.5.1	0305.49	Flounders, halibuts, soles
	smoked	035.03.5.5	0305.49	Herrings, sardines, anchovies
		035.03.5.6	0305.49	Tunas, bonitos, billfishes
		035.03.5.7.69	0305.49	Mackerels nei
		035.03.5.8	0305.49	Sharks, rays, chimaeras
		035.03.5.9.95	0305.49	Marine fish <i>nei</i>
7. Crustaceans live,	71. Crustaceans	036.0.1.3.1.50	0306.36	Freshwater shrimps and prawns
fresh, chilled,	live, fresh or chilled	036.0.1.3.2	0306.33	Crabs
frozen, salted, in		036.0.1.3.3	0306.31	Lobsters, spiny-rock lobsters, etc
brine or dried,		036.0.1.3.5	0306.36	Shrimps, prawns, etc.
smoked	72. Crustaceans	036.0.1.4.1.50	0306.17	Freshwater shrimps and prawns
(036)	frozen	036.0.1.4.2	0306.14	Crabs and crab meat
		036.0.1.4.3	0306.11	Lobsters, lobster meat
	72 G	036.0.1.4.5	0306.17	Shrimps, prawns, etc.
	73. Crustaceans, dried, salted or in	036.0.1.5	0306.99	
0.14.15	brine, smoked	0250555	000= ::	
8. Molluscs live,	81. Molluscs live,	036.0.2.3.3	0307.11	Oysters
fresh, chilled,	fresh or chilled	036.0.2.3.4	0307.31	Mussels
frozen, salted, in brine or dried,		036.0.2.3.7.40	0307.42	Cuttlefishes and squids
smoked	92 Mallar C.	036.0.2.3.9.91	0307.91	Molluscs nei
(036.0.2)	82. Molluscs frozen	036.0.2.4.2.10	0307.83	Abalone
(030.0.2)		036.0.2.4.3	0307.12	Oyster
		036.0.2.4.4	0307.32	Mussels Cuttlefishes and savids
		036.0.2.4.7.40	0307.43	Cuttlefishes and squids Molluscs nei
		036.0.2.5.2.10	0307.92	Abalone
		036.0.2.5.3	0307.87	Oysters
	1	030.0.4.3.3	0307.17	Oyaicia

Division	Group	ISSCFC Code	HS Code	Commodities
	83. Molluscs, dried,	036.0.2.5.4	0307.39	Mussels
	salted or in brine,	036.0.2.5.7.40	0307.49	Cuttlefishes and squids
	smoked	036.0.2.5.9.91	0307.99	Molluscs nei
9. Fish, crustaceans,	91. Fish prepared or preserved	037.1.1.6.94	1604.19	Fish not minced, prepare or preserve in airtight containers
molluses and other aquatic		037.1.1.6.95	1604.19	Fish not minced, prepare or preserve not in airtight containers
invertebrates, prepared or preserved	92. Crustaceans, mollusks, and other aquatic	-	-	Crustacean and mollusc preparations in airtight containers
(037)	invertebrates prepared or preserved	037.2.3.9.91	1605.40	Crustacean and mollusc preparations, not in airtight containers
10. Meals, solubles and similar animal feedingstuffs, of aquatic animal origin (081)		081	2301.20	
11. Aquatic animals, oils and facts (411)		411	1504.10	
12. Seaweeds and aquatic plans products thereof		292.9.1	1212.29	

Annex 24

CLOSING REMARKS

Mr. Koichi Honda, SEAFDEC Deputy Secretary-General

Representatives from the ASEAN Member States, Representative from FAO Headquarter, My colleagues from SEAFDEC Secretariat and Departments, Ladies and Gentlemen, Good Afternoon!

After two days of discussion and deliberation, we have eventually come to the last session of the Consultation. Several topics and issues have been discussed towards improving the "Regional Framework for Fishery Statistics of Southeast Asia," and in particular the inclusion of statistics on fish processing and on fish import and export for regional compilation. And finally we have now reached some agreement on how to move forward on these issues, although there are some of the remaining issues that the Secretariat would further coordinate with you ad referendum.

I therefore would like to take this opportunity to express my appreciation to all participants for sharing your views and recommendations during the discussion. I believe that statistics is one of the important bases for policy planning and development of the fisheries sector, and I do hope that our task in improving the Regional Statistics Framework would contribute to improving statistics not only for SEAFDEC at the regional level, but also for your respective countries.

And as the SEAFDEC staff has informed you at the beginning that the work for us is not only for this Consultation, but there will be a series of work to discuss different components of the Regional Statistics Framework, I therefore look forward to close collaboration and cooperation from all countries during this exercise in the near future.

With that, I would like to declare the Regional Technical Consultation closed, and I wish you all stay safe and keep up with good health during the COVID situation.

Thank you very much!